

# KNOXVILLE/KNOX COUNTY METROPOLITAN PLANNING COMMISSION CITY OF KNOXVILLE CLOSURE OF PUBLIC RIGHT-OF-WAY

► FILE #: 6-A-09-SC		AGENDA ITEM #:	10
POSTPONEMENT(S):	6/11/09	AGENDA DATE:	7/9/2009
APPLICANT:	GARY MITCHELL		
TAX ID NUMBER:	94 L A 02401		
JURISDICTION:	Council District 6		
SECTOR PLAN:	Central City		
GROWTH POLICY PLAN:	Urban Growth Area (Inside City Limits)		
ZONING:	C-3 (General Commercial)		
WATERSHED:	Second Creek		
<ul> <li>RIGHT-OF-WAY TO BE CLOSED:</li> </ul>	Ramsey St		
► LOCATION:	Between Western Avenue and Blackstock Avenue		
IS STREET:			
(1) IN USE?:	No		
(2) IMPROVED (paved)?:	Yes		
APPLICANT'S REASON FOR CLOSURE:	Handicap crossing from parking to build and there is a hairpin turn where tractor		narrow,
DEPARTMENT-UTILITY REPORTS:	No objections received as of 5/30/09; subje including fire department equipment access right-of-way area.		

#### **STAFF RECOMMENDATION:**

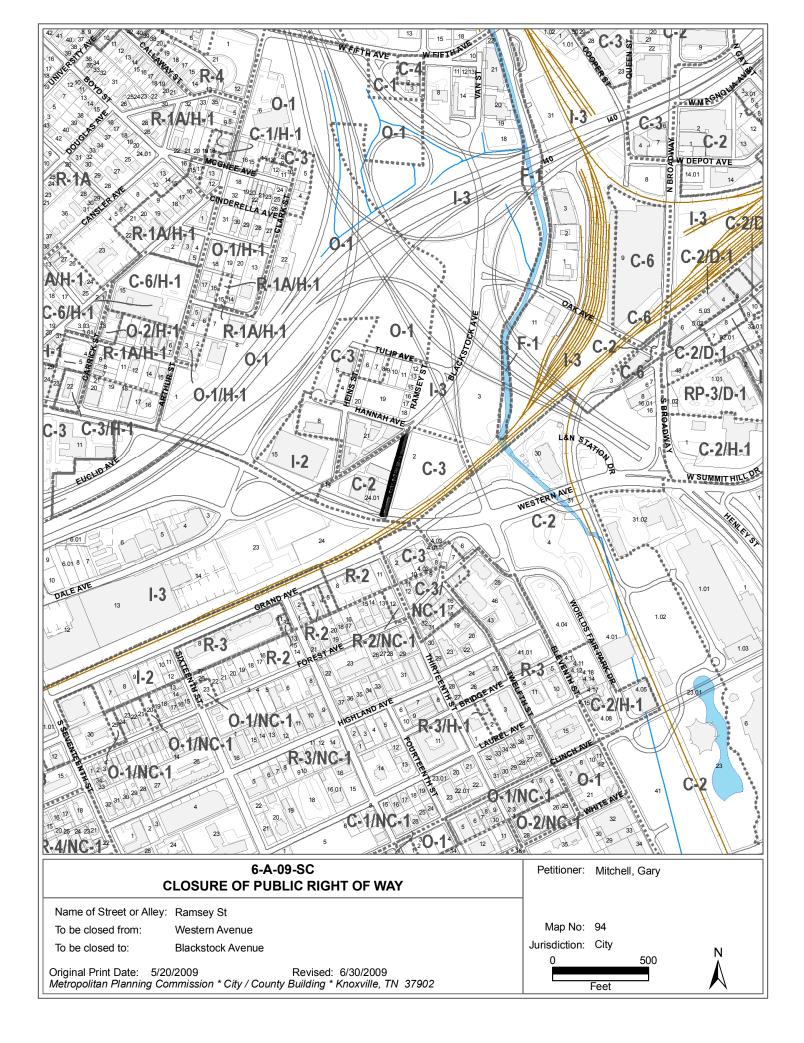
#### APPROVE the closure, subject to any required easements, including the Fire Department's needs, and addressing the Engineering Department's concerns prior to City Council action. (See attached letters.)

The closure of this section of Ramsey St. will not adversely impact public access to property in the area, or access through the community. However, the concerns of the Engineering Department and Fire Department need to be adequately addressed before this closure gets final approval.

### COMMENTS:

The adjoining property owners have signed that they are in agreement with this closure request.

If approved, this item will be forwarded to Knoxville City Council for action on 8/11/2009 and 8/25/2009. If denied, MPC's action is final, unless the action to deny is appealed to Knoxville City Council. The date of the appeal hearing will depend on when the appeal application is filed. Appellants have 15 days to appeal an MPC decision in the City.



6-A-09-SC\_Cor\_CityEngZ



CITY OF KNOXVILLE

BILL HASLAM, MAYOR

Stephen J. King, P.E. Director of Public Works Brently J. Johnson, P.E., R.L.S. Deputy Director of Engineering



June 5, 2009

Mr. Ken Pruitt, Principal Planner Metropolitan Planning Commission Suite 403, City County Building Knoxville, Tennessee 37901

SUBJECT: Request to Close Ramsey Street from Western Avenue to Blackstock Avenue MPC File #6-A-09-SC / City Blocks 09266 & 09267

Dear Mr. Pruitt:

This is a supplement to my letter of June 2, 2009. Since then questions have been raised concerning the effect of this potential closure on traffic flow in the area. This is being evaluated at this time. However, until this issue and those noted in my June 2 letter have been answered and resolved, the Engineering Department cannot support this request

\*\*\*

If you have any questions, please call You can reach me at 215-2148

Sincerely

Floyd R Smith, R L S. Technical Services Administrator

C: Mark Tucker, R.L.S., Robert G. Campbell & Associates (Fax only: 947-7556) David McGinley, P.E., Engineering Planning Chief File

kp090605cls RamseySt 6-A-09-SC doc

6-A-09-SC\_cor\_cityeng.



BILL HASLAM MAYOR



Stephen J. King, P.E. Director of Public Works Brently J. Johnson, P.E., R.L.S. Deputy Director of Engineering



June 2, 2009

Mr. Ken Pruitt, Principal Planner Metropolitan Planning Commission Suite 403, City County Building Knoxville, Tennessee 37901

SUBJECT: Request to Close Ramsey Street from Western Avenue to Blackstock Avenue MPC File #6-A-09-SC / City Blocks 09266 & 09267

Dear Mr. Pruitt:

The Engineering Department cannot support closing this right-of-way as currently shown and described on the survey exhibit prepared by Robert G. Campbell & Associates The area to be closed extends too far into the right-of-way of Blackstock Avenue.

de riĝi ride atr

Another issue involves the Tennessee Department of Transportation Western Avenue is a State right-of-way. If Ramsey Street were to be closed in the future, the Western Avenue road under the viaduct will become a dead-end road. Motorists entering it from Blackstock must be able to turn around on public right-of-way. If the existing pavement is not adequate, the turn-around area may have to be increased or modified. This question needs to be answered before we can support this closure request. If additional construction is necessary, we will need confirmation from TDOT that they will allow it.

If you have any questions, please call. You can reach me at 215-2148.

Sincerely,

Floyd R Smith, R L S, Technical Services Administrator

C: Mark Tucker, R.L.S., Robert G. Campbell & Associates (Fax only: 947-7556) David McGinley, P.E., Engineering Planning Chief File

kp090602cls RamseySt 6-A-09-SC doc

6-A-09-5C\_cor\_Knoxville Fire Dept.



Agenda Item # 10

# CITY OF KNOXVILLE

BILL HASLAM MAYOR

11 May 2009

RECEIVED Knoxville Fire Department MAY 1 2 2009 METROPOLITAN PLANNING COMMISSION

Mr. Mark Donaldson Metropolitan Planning Commission City County Building 400 Main Street, Suite 403 Knoxville, TN 37902

Mr. Donaldson & Metropolitan Planning Commission:

The City of Knoxville Fire Department is submitting this letter in reference to the closure of Ramsey Street between Western Avenue and Blackstock Avenue, City Block 09266 and 09267, Council District 6, Central City Sector 6-A-09-SC

With regard to FD access to the building from the Ramsey Avenue side, there is an outside standpipe connection at midpoint which must remain accessible to Engine Companies for water supply to interior fire attack teams. Engine Companies must also have access to KUB hydrant #734, which is on the East side of Ramsey Avenue near the corner at Western Avenue.

Additionally, Ladder Company access with regard to fire attack using the ladder tower's main water stream is crucial. Even more important is ladder tower access to the windows or the roof on the Ramsey Street side to provide egress for firefighters who may be trapped or in need of assistance

Thank you for your consideration of these public safety concerns

Sincerely,

indial

Jeff Kindrick Pre-Fire Planning Officer

Cc: Robert L. Key, Fire Chief Robert Pressley, Deputy Fire Chief 6-A-09-SC\_COr\_KUB



RECE EC MAY 1 5 2009 METROPOLITAN PLANNING COMMISSION

May 15, 2009

Mr. Ken Pruitt Knoxville-Knox County Metropolitan Planning Commission Suite 403, City-County Building Knoxville, Tennessee 37902

Dear Mr. Pruitt:

## Re: Right-of-Way Closure Request 6-A-09-SC

We have reviewed our records and find that we have existing utility facilities located within the subject right-of-way. The approximate location of these facilities is indicated on the enclosed prints. However, KUB does not release and hereby retains all easements and rights for existing utility facilities, whether or not shown on these prints.

Should this right-of-way be closed, KUB will require the following permanent easement for its utility facility.

Electric – 25 feet on each side of the centerline of the electric line, 50 feet total width Water – 7.5 feet on each side of the centerline of the water line, 15 feet total width Sewer – 7.5 feet on each side of the centerline of the wastewater line, 15 feet total width

So long as these conditions are met, KUB has no objection to the closure of this right-of-way. If you have any questions regarding this matter, please call me at (865) 558-2752.

Sincerely,

hery & Myers Cheryl E. Myers

Engineering

cem/ggt

Enclosure

MPC July 9, 2009

Electricity • Gas • Water • Wastewater

Agenda Item # 10

P.O. Box 59017 • Knoxville, TN 37950-9017 • (865) 524-2911 • www.kub.org

6-A-09-SC\_COT\_ATET





May 19, 2009

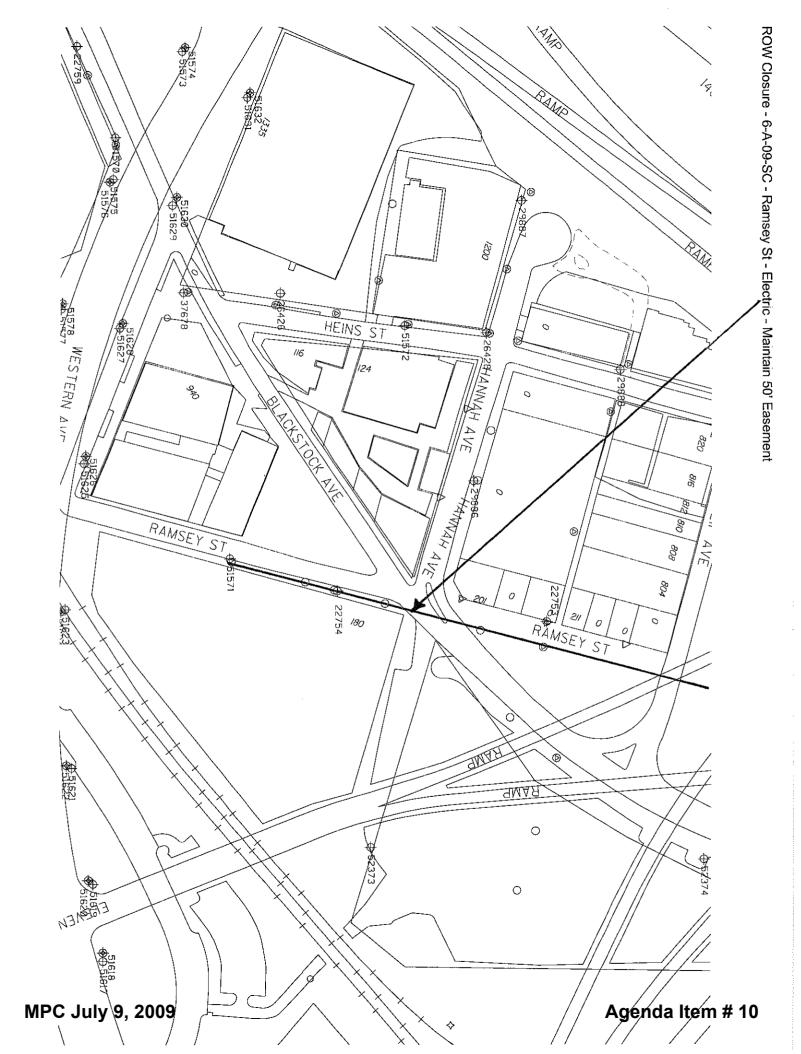
**IO: Metropolitan Planning Commission** 

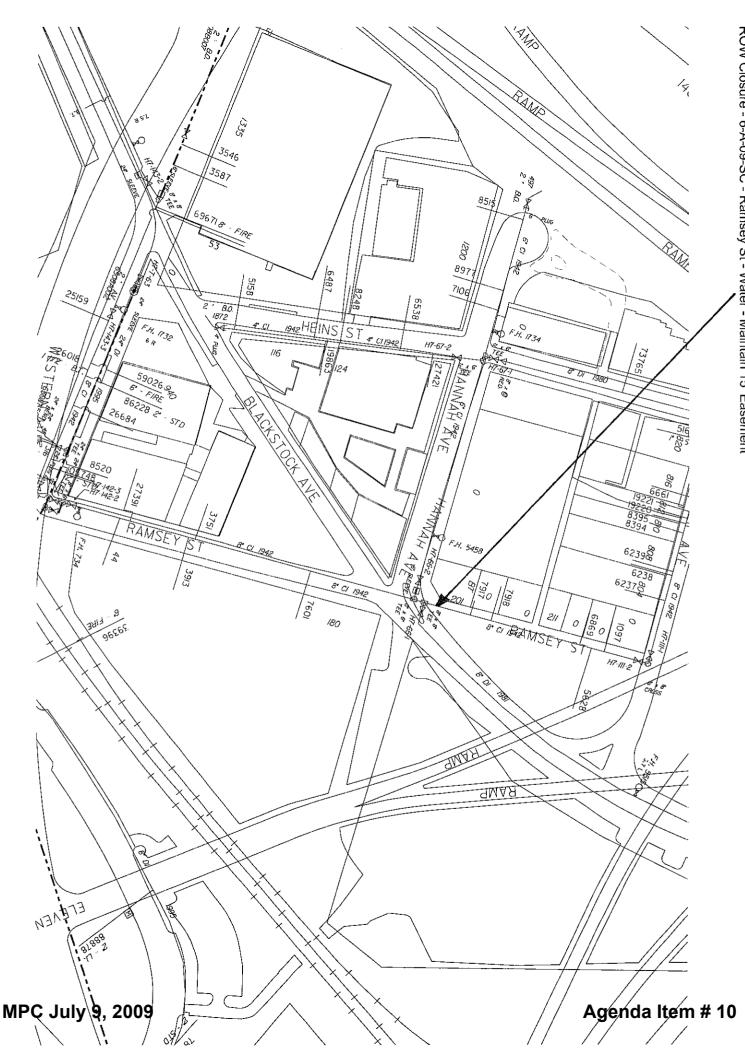
FROM: Walter Primm AT&T 9733 Parkside Dr. Knoxville, TN 37922

SUBJECT: GARY MITCHELL – Closure of Ramsey Street between Western Avenue and Blackstock Avenue. City Block 09266 and 09267 Council District 6, Central City Sector. 6-A-09-SC

AT&T has facilities in this area. The closing will be satisfactory as originally proposed with an easement to maintain and replace our plant as needed in the area in question.

Thank you. Run Walter Primm





ROW Closure - 6-A-09-SC - Ramsey St - Water - Maintain 15' Easement

