

KNOXVILLE/KNOX COUNTY METROPOLITAN PLANNING COMMISSION CITY OF KNOXVILLE CLOSURE OF PUBLIC RIGHT-OF-WAY

► FILE #: 1-A-17-SC AGENDA ITEM #: 11

AGENDA DATE: 1/12/2017

► APPLICANT: BRETT HONEYCUTT

TAX ID NUMBER: 94 D C 006&01001 View map on KGIS

JURISDICTION: Council District 4

SECTOR PLAN: Central City

GROWTH POLICY PLAN: Urban Growth Area (Inside City Limits)

ZONING: C-2 (Central Business District) and C-3 (General Commercial)

WATERSHED: Second Creek

► RIGHT-OF-WAY TO BE Fulton Place

CLOSED:

► LOCATION: Between Bearden Place and the northwest corner of parcel 094DC01401

IS STREET:

(1) IN USE?: Yes (2) IMPROVED (paved)?: Yes

► APPLICANT'S REASON Create green space and courtyard behind new restaurant. Provide

FOR CLOSURE: legal egress doors from restaurant.

DEPARTMENT-UTILITY No objections from any departments or utilities have been received by staff

REPORTS: as of the date of this report.

STAFF RECOMMENDATION:

► RECOMMEND that City Council APPROVE the closure of the portion of Fulton Place, as requested, subject to any required easements and subject to the following condition:

1. The 4 conditions included in the attached letter from City of Knoxville Engineering (dated January 3, 2017) must be addressed to the satisfaction of that department.

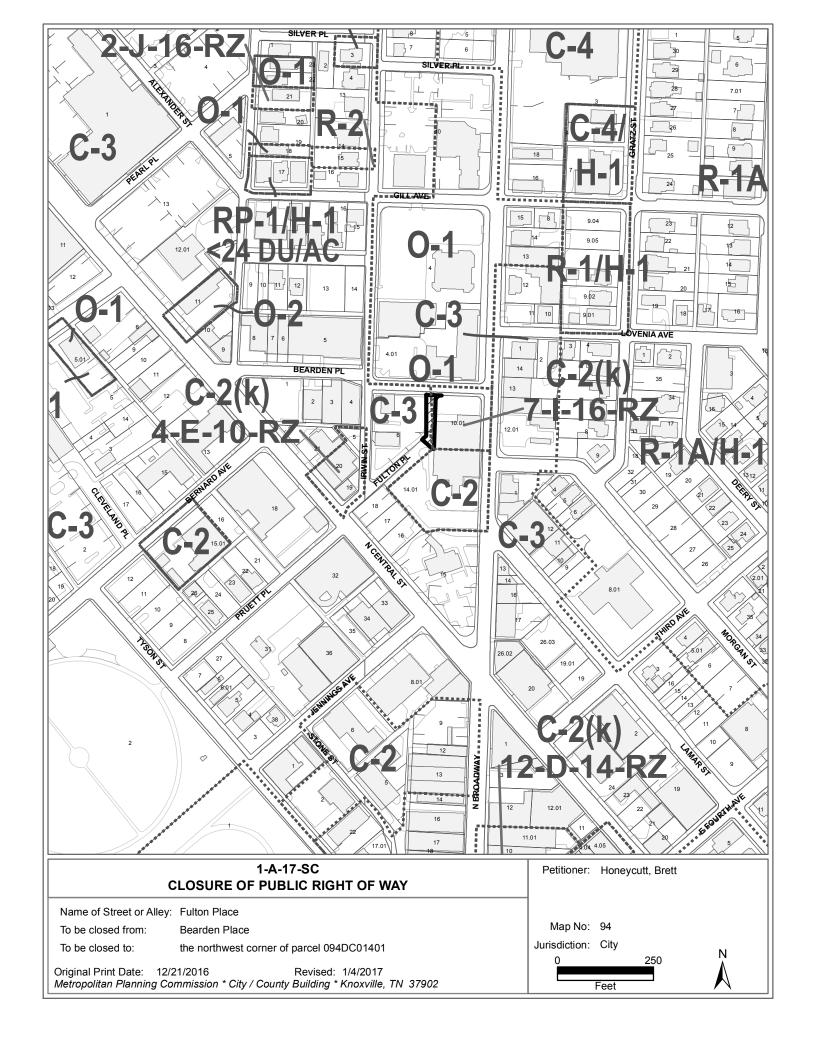
With the above condition included, staff has received no objections from reviewing departments or utilities to this closure.

COMMENTS:

If approved for closure, the applicant states that the right-of-way will be converted to private property associated with a proposed new restaurant. The owners of the surrounding parcels adjacent to the subject right-of-way have signed the canvassing form, indicating agreement with the proposed closure. Staff has not received any objections to the proposed closure. If the applicant is in agreement with the recommendation and conditions, then staff recommends approval.

If approved, this item will be forwarded to Knoxville City Council for action on 2/14/2017 and 2/28/2017. If denied, MPC's action is final, unless the action to deny is appealed to Knoxville City Council. The date of the appeal hearing will depend on when the appeal application is filed. Appellants have 15 days to appeal an MPC decision in the City.

AGENDA ITEM #: 11 FILE #: 1-A-17-SC 1/4/2017 02:32 PM MICHAEL BRUSSEAU PAGE #: 11-1



1-A-17-SC_cor_CityEng

CITY OF KNOXVILLE

RECEIVED

JAN 0 4 2017.

Matropolitan

Planning Commission



January 3, 2017

Mr. Mike Brusseau, AICP, Senior Planner Knoxville-Knox County Metropolitan Planning Commission City-County Building, Suite 403 Knoxville, Tennessee 37902

SUBJECT:

Closure of Fulton Place between Bearden Place and the northwest corner of parcel 094DC01401,

City Block 11764; MPC File # 1-A-17-SC

Mr. Brusseau:

The City Engineering Department has no objections to close the above described right-of-way areas provided the following conditions, subject to City Engineering approval, are met:

- 1. The applicant/owner shall be responsible for placing signage and/or constructing structures, approvable by the City Engineering Department, that clearly block and mark the proposed closure area of Fulton Place as no longer being a public right-of-way or thoroughfare.
- 2. Should this right-of-way be closed, the City will reserve easements for all drainage facilities and utilities, if any, located in or within five (5) feet of the property described herein.
- 3. The applicant shall have one (1) year to complete conditions listed above, unless otherwise stated in a particular item, or the closure shall be considered null and void and of no effect.
- 4. The closing ordinance shall state that this closure shall become effective only after the Engineering Department has provided written verification, to the City Recorder, that conditions have been satisfactorily met.

Sincerely,

Bugani D. Davider

Benjamin D. Davidson, PLS, Technical Services Administrator,

Department of Engineering

Ph: 865-215-2148



RECEIVED DEC 2 9 2016

nsl/logor/sM Planning Commission

December 29, 2016

Mr. Mike Brusseau Knoxville-Knox County Metropolitan Planning Commission Suite 403, City-County Building Knoxville, Tennessee 37902

Dear Mr. Brusseau:

Re:

Right-of-Way Closure Request 1-A-17-SC

Block No. 11764 CLT No. 94 Parcel No. 1401

We have reviewed our records and find that we have existing utility facilities located within the subject right-of-way. The approximate locations of these facilities are indicated on the enclosed prints. However, KUB does not release and hereby retains all easements and rights for existing utility facilities, whether or not shown on these prints.

Should this right-of-way be closed, KUB will require the following permanent easements for its utility facilities.

Electric – 10 feet on each side of the centerline of the electric line, 20 feet total width Gas – 7.5 feet on each side of the centerline of the gas line, 15 feet total width Sewer - 7.5 feet on each side of the centerline of the wastewater line, 15 feet total width Water - 7.5 feet on each side of the centerline of the water line, 15 feet total width

So long as these conditions are met, KUB has no objection to the closure of this right-of-way. If you have any questions regarding this matter, please call me at (865) 558-2483.

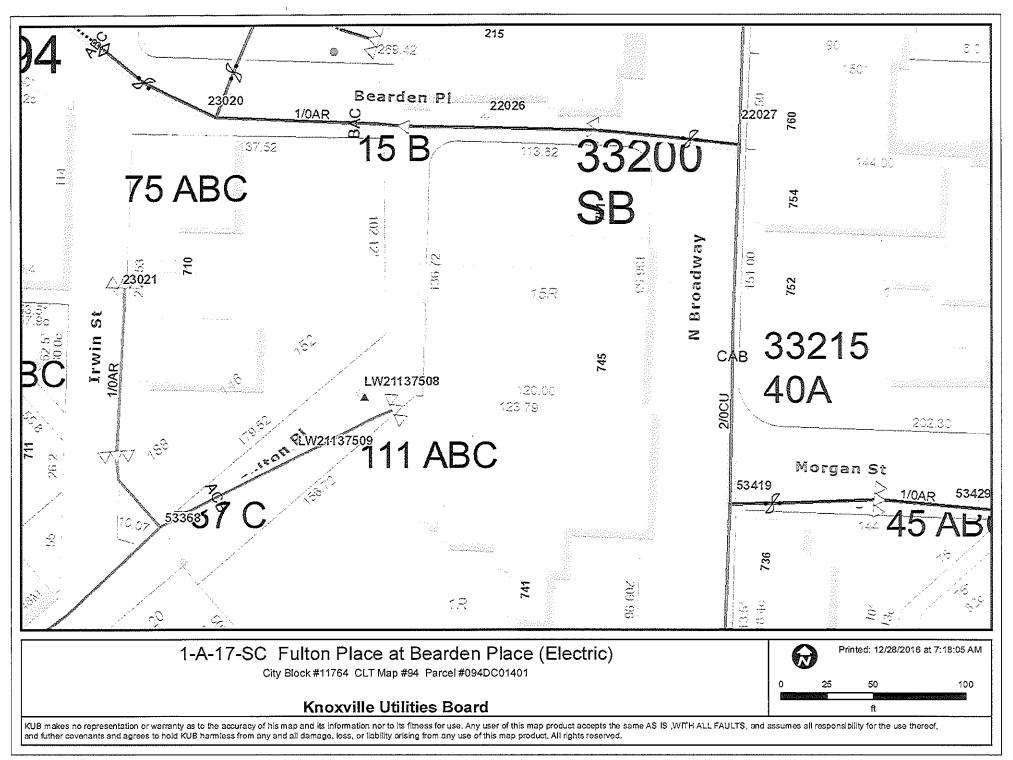
Sincerely,

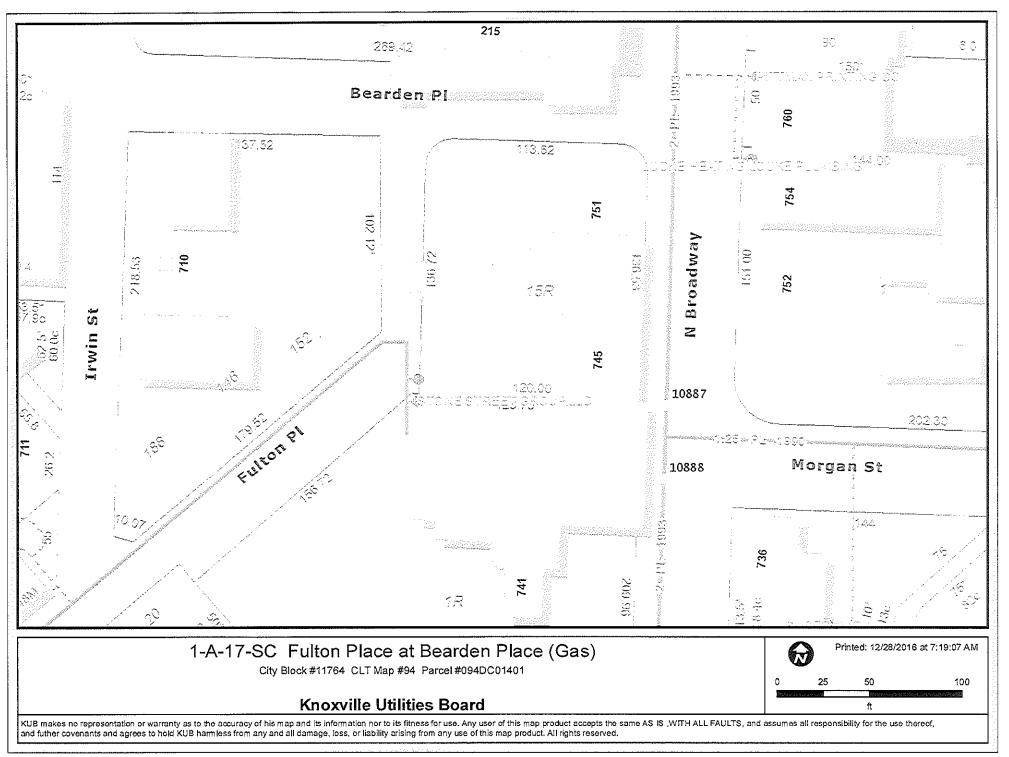
Christian Wiberley

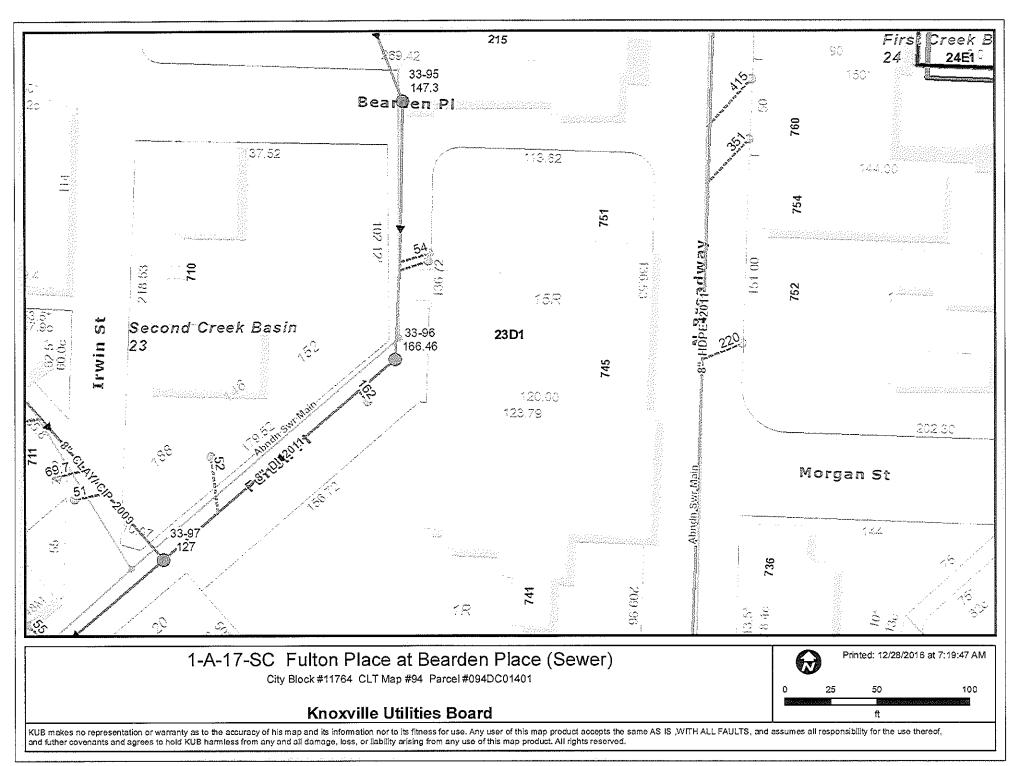
Engineering

CGW/tsj

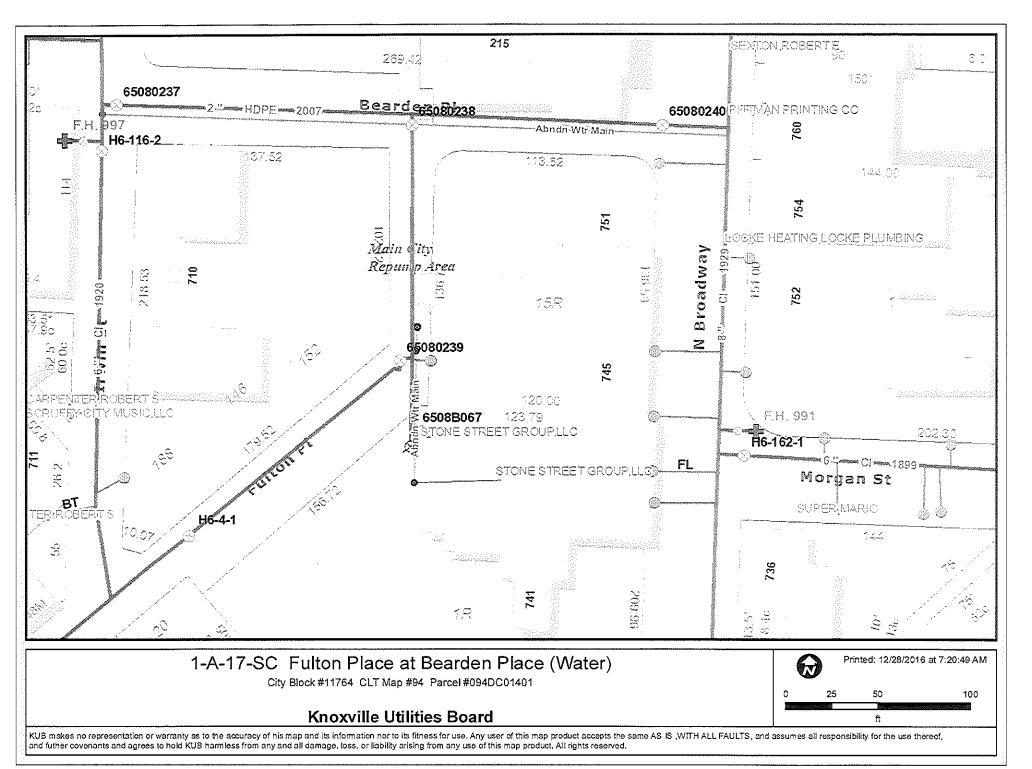
Enclosure







Created By: Christian Wiberley



RIGHT-OF-WAY CLOSURE

PLANNING	Name of App	olicant: <u>BZ</u>	ETT HE	WEYE	free Comment	······································	{ INC	
COMMISSION	Data Eiladı	11/28/16	Eoo D	K750.	ΔΔ Ε	ila Numbari	1-A-77	tur on our che annession /
Guite 403 • City County Building								Charles and the control of the contr
00 Main Street (noxville, Tennessee 37902	Map Number	r: <u>094</u> Zo	ning District:	<u>C-3</u> [City 🗆 (County Sector	: Contral	City
6 6 5 · 2 1 5 · 2 5 0 0 A X · 2 1 5 · 2 0 6 8	luriediction:	: ☑ City	1th c	ouncilmanic	District			,
ww·knoxmpc·org	Junsulchon		O	Junchmanic	District			
INFORMATION:		week.						
Name of Right-of-Way:	FULTO	M PL						
Type of Right-of-Way:	gr ·	□Alley						
Location of Right-of-Wa	y:	·			See the second	a company	\$	
BETWEEN (Cily Block or				store	DEAR	- May Y	loope CAC	4
AND (City Block or Lot w	* * / *	-			n = 15			
Right-of-Way is: In	Use ☑ Yes	□ No - • • • • • • • • • • • • • • • • • • •	mproved (exa	nple: pave	d) La Yes	∐ No	× 5544	
Reason for Closure:								
FEET ASSESSA.	MEDVIDE	and have been been been been been been been be	and the first of	<u> </u>	a facility for	The sol to	es in li	Fright S. A.
			•			-		
		·····						
TO BE CLOSED:								
From: (Street, Alley, Other Bearden Place	-		l l	o: (Street, A				
Deargen Place			-	Irwin	1 Otrees	Γ		
			-					
			-					
			-					
			-					
ALL CODDECDONDENC	OF DELATIMO	TO THE ADD	LICATION CI	OULD DE (CENT TO.			· · · · · ·
ALL CORRESPONDENC		JEZ AVE	LICATION SH	OULD BE	SEIVI IU:			<u> </u>
BRETT HONEY CL		JOXVILLE	TN 3	7920		365-223.	9457	
Name: (Print)	Address	• City	 State 	•	Zip •	Phone	• Fax	(
AUTHORIZATION OF A	PPLICATION:							
7.01110/12/110/1 01 7/	· Lioninom		 					
I hereby certify that I am t		applicant, or re	presenting the	applicant a	ind ALL pro	perly owners in	rvolved in t	his request
or holders of option on sa	me.	Signatu	ro. 4//	1/7/	Commence in the contract of th	en e		
		ыўнац						
	1720 UE							
Name: (Print)	Address	· City	 State 	•	Zip •	Phone	• Fax	(
APPLICATION ACCEPT	ED BY:	6612						
· · · · · · · · · · · · · · · · · · ·	- 1100	- 100 P 10						

MPC January 12, 2017

RIGHT-OF-WAY CLOSURE CANVASS FORM

All owners and holders of option on property abutting the proposed closure must sign the list below and express their opinion about this closure. A map showing the location and addresses of these properties must accompany this application.

ADDRESS	SIGNATURE	Agree	Disagree
745 A BRUANWAY	DA-LV	/	
745 A BROADWAY 751 N BROADWAY 710 FRWIN STREET	MA	/	
710 PRWIN STREET			
	9 ,		

