

## **SUBDIVISION REPORT -CONCEPT/USE ON REVIEW**

► FILE #: 6-SA-20-C AGENDA ITEM #: 21

> AGENDA DATE: 6-A-20-UR 8/13/2020

POSTPONEMENT(S): 6/11/2020

SUBDIVISION: **WOODBURY CROSSING** 

▶ APPLICANT/DEVELOPER: WC WOODBURY CROSSING LIMITED PARTNERSHIP

OWNER(S): Peoples Bank of the South

TAX IDENTIFICATION: 21 00203 View map on KGIS

JURISDICTION: County Commission District 8

STREET ADDRESS: 7605 Twin Oak Ln.

► LOCATION: Southeast terminus of Edwards Place Blvd., southeast of Thompson

School Rd.

SECTOR PLAN: Northeast County

**GROWTH POLICY PLAN:** Planned Growth Area

WATERSHED: **Beaver Creek** 

APPROXIMATE ACREAGE: 30.748 acres

ZONING: PR (Planned Residential)

EXISTING LAND USE: Vacant land & Single family residential

Multi-dwelling development PROPOSED USE:

SURROUNDING LAND

The subject site is located within the Edwards Place subdivision and general **USE AND ZONING:** area has been transitioning from a rural area to a residential area with small, single-family lots. Rezonings to PR began in the mid-1990s, with PR

developments being built through the early 2000s. Gibbs Elementary, Middle, and High Schools are nearby to the south off of Tazewell Pike.

NUMBER OF LOTS: 1

SURVEYOR/ENGINEER: Charles Garvick / Chadan Engineering, Inc.

ACCESSIBILITY: Access is via Edwards Place Blvd, a local street with 26' of pavement width

within 50' of right-of-way, and via Lawgiver Circle, a local street with 26' of

pavement width within 50' of right-of-way.

SUBDIVISION VARIANCES

**REQUIRED:** 

**VARIANCES REQUIRING PLANNING COMMISSION APPROVAL:** 

1) Reduction of vertical curve K value from 25 to 12, Edwards Place

Blvd at STA 0+49.

2) Reduction of vertical curve K value from 25 to 12, Edwards Place

Blvd at STA 1+48.3.

ALTERNATIVE DESIGN STANDARDS REQUIRING PLANNING

**COMMISSION APPROVAL:** 

1) Reduction of horizontal curve radius on Lawgiver Circle from 250

feet to 100 feet at STA 0+26.

8/6/2020 03:12 PM MIKE REYNOLDS PAGE #: AGENDA ITEM #: 21 FILE #: 6-SA-20-C 21-1

#### STAFF RECOMMENDATION:

▶ APPROVE variances 1-2 and the Alternative Design Standard based on the recommendations of the Knox County Department of Engineering and Public Works and because the site conditions restrict compliance with the Subdivision Regulations and the proposed variances and alternative design standards will not create a traffic hazard.

#### APPROVE the Concept Plan subject to 5 conditions.

- 1) Connection to sanitary sewer and meeting any other relevant requirements of the utility provider.
- 2) Meeting all applicable requirements of Knox County Engineering and Public Works.
- 3) Installation of sidewalks into the cul-de-sacs as identified on the development plan.
- 4) Providing a 50' wide sidewalk easement from the Lawgiver Circle cul-de-sac to the property boundary to the east, along the southern boundary of Lot 30, Edwards Place Unit 4. This easement may be reduced in width with the approval of Knox County Engineering and Public Works once the final alignment of the sidewalk is determined. If this sidewalk easement is approved, the proposed sidewalk easement shown on the Concept Plan that extends south from Lawgiver Circle to Beaver Creek can be eliminated.
- 5) A final plat application based on this concept plan will not be accepted for review until certification of design plan approval has been submitted to Planning staff.

## ► APPROVE the development plan for up to 80 multi-dwelling (apartment) units as shown, subject to 5 conditions.

- 1) Meeting all applicable requirements of the Knox County Zoning Ordinance.
- 2) Meeting all applicable requirements of the Knox County Department of Engineering and Public Works.
- 3) Installation of sidewalks for the multi-dwelling development as identified on the development plan. Sidewalks shall meet all applicable requirements of the Americans with Disabilities Act (ADA).
- 4) Installing all landscaping for the apartment development, as shown on the landscape plan, within six months of issuance of occupancy permits for the project, or posting a bond with the Knox County Department of Engineering and Public Works, to guarantee such installation.
- 5) Providing a 60-foot greenway easement along the southeastern side of Beaver Creek, as shown, or as otherwise required by Knox County Parks and Recreation.

With the conditions noted, this plan meets the requirements for approval in the PR District, and the other criteria for approval of a use on review.

#### **COMMENTS:**

#### Summary

Construction of an 80-unit multi-dwelling (apartment) development located at the terminus of Edwards Place Boulevard on an unbuilt portion of the Edwards Place subdivision (approximately 30.75 acres). The proposal also includes the installation of cul-de-sacs, with sidewalk extensions, at the terminus of Edwards Place Boulevard and Lawgiver Circle. There are three, 3-story apartment buildings clad with brick foundations and vinyl siding for the majority of the facades. There are shutters on the elevations facing the internal parking lot and the north elevations of the two buildings closest to the houses. A dense evergreen landscape screening is proposed along the north property boundary to buffer the development to the adjacent houses. A sidewalk will be extended from the apartment development to the public sidewalk on Edwards Place Boulevard. A greenway easement is provided on the south side of Beaver Creek and a 50' sidewalk easement is recommended from the Lawgiver Circle cul-de-sac east to the property boundary, on the south side of Lot 30. The property to the east had a Concept Plan approved in 2017 (Twin Oak Landing – 4-SA-17-C) with a 10' sidewalk easement that extended to the Edwards Place boundary just south of the recommended 50' easement. The 2017 Concept Plan is now expired so the easement on the adjacent property will need to be reestablished when that property is developed sometime in the future. The recommended 50' easement on the subject property is recommended so there is some room to adjust the sidewalk to and meet ADA standards once the layout and grades of the adjacent property are known. If the subject property proposes lots around the Lawgiver Circle culde-sac, the width of the sidewalk easement can be reduced with the approval of Knox County Engineering and Public Works so that a sidewalk connection to the adjacent property is still feasible.

#### Background

The Edwards Place subdivision was originally approved in 2007 (2-SI-07-C / 2-K-07-UR) with 187 single family residential lots. The unbuilt portion of the subdivision was reapproved in 2013 (11-SA-13-C) with the same layout and number of lots. Lawgiver Circle was intended to wrap around Forest Willow Lane and connect to the

southern portion of Edwards Place Boulevard, and there was to be a street that extended to the south side of Beaver Creek with lots in the hillside area adjacent to the Gibbs school property. This forested hillside area is now intended to remain undisturbed.

Sidewalks were required throughout the subdivision and there was a requirement to make a pedestrian connection to the school property, if desired by Knox County Schools. Because the number of lots within the subdivision, the planning commission also required an amenity area that was to be located on the south side of Beaver Creek, near the terminus of Twin Oak Lane. The amenity was never constructed and the location is now part of the subject property. The 2007 Use on Review approval also had a requirement to connect to the terminus of Twin Oak Lane.

The installation of the required sidewalks began with the construction of houses sometime between 2016 and 2018. Most of the sidewalks were installed in areas with the least amount of vehicle traffic. Edwards Place Boulevard will be the most heavily traveled road in the neighborhood and it is currently without a sidewalk for the majority of its length.

The 2007 and 2013 Concept Plan approvals had a condition that allowed Knox County Engineering and Public Works to require traffic calming to be installed. This could still be an option going forward to help slow down traffic, particularly on Edwards Place Boulevard.

#### Density

The PR (Planned Residential) zoning allows up to 4 dwelling units per acre (du/ac). The apartment development will have a density of 2.6 du/ac. The existing neighborhood consists of 95 lots on approximately 22.5 acres (4.22 du/ac). The combined density for the Edwards Place subdivision and the Woodbury Crossing apartments is approximately 3.3 du/ac (175 units on 53.25 acres). An additional 38 dwelling units could be constructed based on the current zoning of PR up to 4 du/ac. The Traffic Impact Study (TIS) states that if Lawgiver Circle is extended further toward Beaver Creek and the eastern end of the apartment development, an additional 22 lots could be created. If additional lots were proposed, a new Concept Plan and Use on Review approval would be required. The TIS took these additional lots into consideration to ensure the maximum amount of potential traffic was considered.

Proposal -- Concept Plan (Cul-de-sacs)

The Concept Plan is for the dedication of right-of-way and the installation of the cul-de-sacs at the end of Edwards Place Boulevard and Lawgiver Circle. The cul-de-sacs are necessary to provide the turnaround at the end of a public road required by the subdivision regulations. The sidewalks in the neighborhood will be extended into the cul-de-sacs.

The two vertical curve (K value) variances are for the crest curves on both ends of the proposed Edwards Place Boulevard cul-de-sac. The reduced K values at the end of the existing Edwards Place Boulevard roadway will allow less of the existing road to be regraded and have less impact on the adjacent properties. The other K value reduction is for the transition from the cul-de-sac to the apartment parking lot. The horizontal curve reduction is for cul-de-sac at the end of Lawgiver Circle and is a requested alternative design standard. The Knox County Department of Engineering and Public Works supports these requests. The requested K value of 12 meets AASHTO standards for streets with a 25 mph design speed and the 100' horizontal curve would be allowed if Lawgiver Circle was less than 1000' long (the existing road is approximately 1050' long before the cul-de-sac is added).

Proposal -- Use On Review (Multi-Dwelling Development Plan)

The Use on Review request is for an 80-unit multi-dwelling (apartment) development located between the existing single-family subdivision and Beaver Creek which runs through the middle of the subject property. The apartment development will be built approximately 10' lower than the houses to the north and a dense evergreen landscape screen is proposed along the north property line. There are three proposed buildings, with the two buildings closest to the existing houses having smaller footprints. The buildings will be 3 stories tall, with exception of 1/3 of the larger building on the south side of the parking lot being 2 stories tall in the middle. There will also be a 1 story clubhouse building with a swimming pool south of the entry driveway. The development does not propose a gated entry.

Access will be provided via Edwards Place Boulevard, a local street through the Edwards Place subdivision that connects to Thompson School Road, a major collector street. Edwards Place Boulevard is 26' wide with a

short segment of sidewalk on the southern end of the street. The apartment development will extend a sidewalk on their property to the public sidewalk at the cul-de-sac.

A 60' wide greenway easement is being provided on the southeast side of Beaver Creek at the request of Knox County Parks and Recreation. The Knox County Greenway Corridor Study proposes a greenway along Beaver Creek and the preferred route in this area runs through this property (see Exhibit A). The previous approvals for Edwards Place and the adjacent Twin Oak Landing subdivision (approved and not developed) had requirements to make a pedestrian connection to the Gibbs school property. In conversations with the school system, the preferred location for a pedestrian connection is the one approved in the Twin Oak Landing subdivision that was at the end of the Gibbs Elementary School driveway, just as the driveway forks and extends up the hill to Gibbs Middle School. The proposed 40' sidewalk easement from Edwards Place subdivision to the former Twin Oak Landing subdivision will allow a pedestrian connection to be established to the school property as the adjacent properties are developed.

#### Traffic Impact Study

The Woodbury Crossing Traffic Impact Study (CDM Smith, Revised May 2020) was prepared to address the impact of the proposed apartment development on Thompson School Road. The Edwards Place subdivision was previously studied in 2007 for 187 single-family lots. This study only analyzed impact of the development on the Edwards Place Boulevard and Thompson School Road intersection, it did not analyze the impact on the internal neighborhood streets. The conclusion of the TIS was that no improvements are necessary at the Thompson School Road intersection and that the apartment development must connect to the terminus of Edwards Place Boulevard in accordance with the requirements of Knoxville-Knox County Planning and Knox County Engineering and Public Works.

#### Open Space

The 2007 Use on Review approval had a condition of providing both active and passive recreational uses on a 1.63 acre common area. According to the staff report, this is because the subdivision was going to have more than 150 houses. The Edwards Place subdivision currently has 95 houses which is less than the threshold that would have warranted the inclusion of the amenity.

The apartment development does not propose to use the forested hillside area on southeast side of the creek. The applicant or property owner should discuss with Knox County Parks and Recreation about the potential of using this area as a park along the proposed greenway.

## EFFECT OF THE PROPOSAL ON THE SUBJECT PROPERTY, SURROUNDING PROPERTY AND THE COMMUNITY AS A WHOLE

- 1) The proposed development must work with the utility provider to ensure adequate service can be provided to the site and not adversely impact the Edwards Place subdivision that has experienced problems with their utilities.
- 2) The development will stay out of the Beaver Creek stream buffer and leave the forested hillside area on the southeast side of Beaver Creek undisturbed.
- 3) The development is providing a 60' greenway easement on the southeast side of Beaver Creek for future installation by Knox County and a recommended sidewalk easement for future construction from the Lawgiver Circle cul-de-sac to the adjacent property to the east.
- 4) No improvements to Thompson School Road are required for this development based on the anticipated number of vehicle trips and the existing condition of the road in this location.
- 5) The development will not establish the connected road system that the original Concept Plan approval intended which would have dispersed traffic somewhat. This proposal will concentrate more traffic on Edwards Place Boulevard than the original plan for the subdivision intended, however, improvements to this road are not recommended as a condition of approval.
- 6) Dense evergreen landscape screening is proposed along the north boundary line to provide a buffer for the single-family residential uses.

## CONFORMITY OF THE PROPOSAL TO CRITERIA ESTABLISHED BY THE KNOX COUNTY ZONING ORDINANCE

- 1) With the stated conditions, the apartment development meets the standards for development within a PR (Planned Residential) Zone and all other requirements of the Zoning Ordinance.
- 2) The proposed apartment development is consistent with the general standards for uses permitted on

review: The proposed development is consistent with the adopted plans and policies of the General Plan and Sector Plan. The use is in harmony with the general purpose and intent of the Zoning Ordinance. The use is compatible with the character of the neighborhood where it is proposed. The use will not significantly injure the value of adjacent property. The use will not draw additional traffic through residential areas because the Edwards Place subdivision was intended to have more house lots in this unbuilt portion of the neighborhood than is proposed by the apartment development and on average, single-family houses generate more vehicle trips per day than an apartment unit.

#### CONFORMITY OF THE PROPOSAL TO ADOPTED PLANS

- 1) The Northeast County Sector Plan designates this property for low density residential use with a maximum density of 5 du/ac. At a proposed density of 2.6 du/ac for the subject property and 3.3 du/ac for the overall development (including the Edwards Place subdivision), the proposed development is consistent with the Sector Plan.
- 2) The site is located within the Planned Growth Area on the Knoxville-Knox County-Farragut Growth Policy Plan map.

ESTIMATED TRAFFIC IMPACT: A traffic impact study was prepared by the applicant. The findings of that study were used in formulating the recommendations of this staff report.

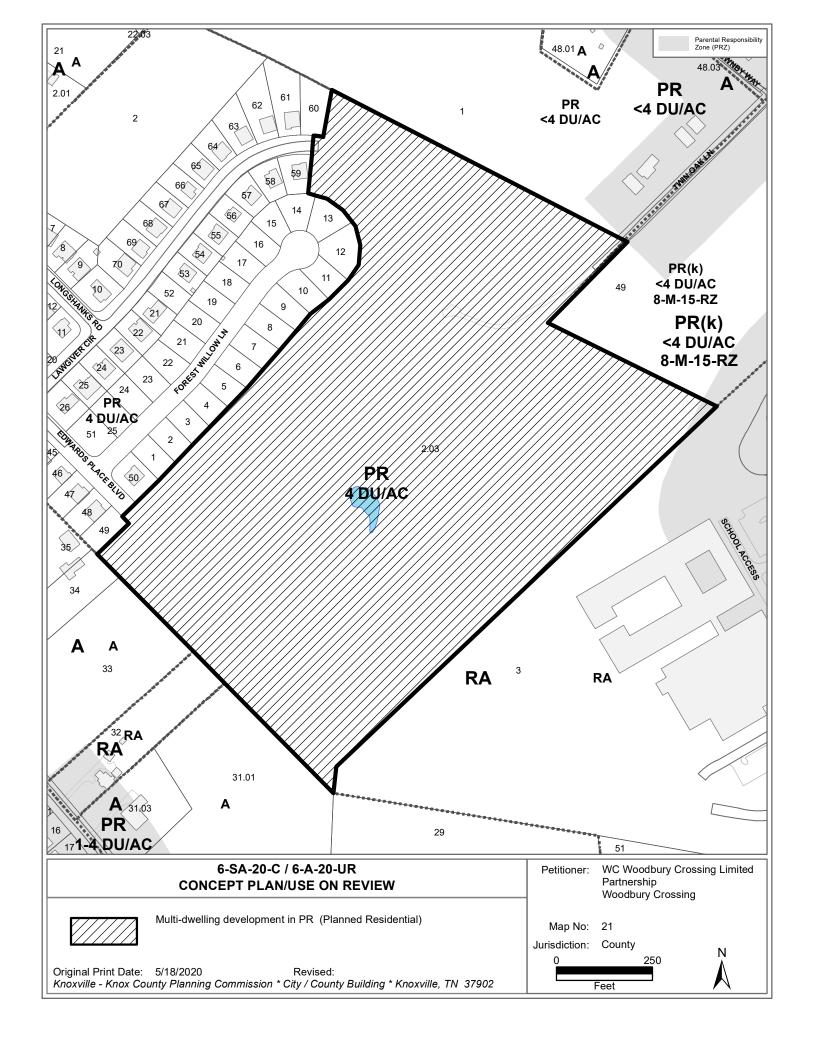
ESTIMATED STUDENT YIELD: 7 (public school children, grades K-12)

Schools affected by this proposal: Gibbs Elementary, Gibbs Middle, and Gibbs High.

- Potential new school population is estimated using locally-derived data on public school student yield generated by new housing.
- Students are assigned to schools based on current attendance zones as determined by Knox County Schools. Students may request transfers to different zones, and zone boundaries are subject to change.
- Estimates presume full build-out of the proposed development. Build-out is subject to market forces, and timing varies widely from proposal to proposal.
- Student yields from new development do not reflect a net addition of children in schools. Additions occur incrementally over the build-out period. New students may replace current population that ages through the system or moves from the attendance zone.

Knoxville-Knox County Planning Commission's approval or denial of this concept plan request is final, unless the action is appealed to Knox County Chancery Court. The date of the Knox County Chancery Court hearing will depend on when the appeal application is filed.

Knoxville-Knox County Planning Commission's approval or denial of this use on review request is final, unless the action is appealed to the Knox County Board of Zoning Appeals. The date of the Knox County Board of Zoning Appeals hearing will depend on when the appeal application is filed.



#### Site Development Plans For

## **Woodbury Crossing Apartments**

### Edwards Place Boulevard Corryton, Knox County, Tennessee

#### **GENERAL NOTES**

- The Contractor and Subcontractor shall be solely responsible for complying with all Federal, State and local safely requirements, begine with secrotiang pre-auditors at all times for the protection of persons (recluding employees) and properly. If it is also the safe responsibility of the Contractor and Subcontractor to intuitie, maintain and supervise all safely requirements, precautions and programs in connection with this work.
- Exainly utilities shown are from best available records and field investigation, and are not necessarily compilee or east. The Contractor is responsible for the investigation, fusions, support, prosection and restration of all existing utilities and apparentess whether shown in these plans or not. The Contractor and expose all utilities or construction poin to contractors to verify the vertical and satisfactor character between the proposed and extending utilities. The Contractor and and the substance of the contractor of the co
- Chadan Engineering, Inc. assumes no responsibility for the accuracy and/or completeness of the provided surveying and mapping information nor any errors or omissions resulting from missing or inaccurate data.
- The Contractor shall exercise extreme caution when working near existing utilities. It is the Contractor's responsibility to contact the appropriate utility agency prior to exposing the agency's utility. The Contractor is responsible for repeinting any utility that may become damaged during the course of
- All proposed utility locations shall be provided by a state licensed surveyor, prior to installation. The Contractor shall adjust all structures to final grade as needed.
- The Contractor and/or Owner is responsible for coordinating with the electric, gas and communication comparies regarding providing service to the development. Any information shown on plans shall be considered schematic only.
- The tracking or spillage of mud, dirt or debris upon public roads is prohibited and any such occurrence shall be cleaned up immediately by the Contractor. If the Contractor fails to keep the work area clean of debris, or fails to clean mud or dirt, the local jurisdiction may take action and assess the Contractor for the notes that are incurred.
- The Contractor shall exercise extreme caution when excavating in the vicinity of existing trees, taking all reseases possible to protect and preserve them. The Contractor shall be governed by the provisions of his contract with the Owner.
- All field file broken during excavation shall be replaced to its original condition or connected to the storm sewer system. The Contractor shall maintain a set of as-built documents for any file encountered during construction.
- Proposed storm water management basins and conveyance system will be owned by the Owner. It will be the Owner's responsibility to properly maintain and inspect the storm water management system.
- 15. All trenches shall be backfilled or securely plated during nonworking hours

- At all utility crossings where the existing utility is exposed in the trench, the backfill shall consist of compacted granular material between the deeper and shallower pipe. Where proposed utilities or services cross proposed or existing paternat areas, backfill shall be compacted granular extending at least 3 feet beyond the back of ourb or edge of pavement. Cost is to be included in the price bid for related doze.
- Clean water connections to sanitary sewer lines are strictly prohibited, this includes but not limited to, roof drains, foundation drains, yard drains, catch basins and trench drains.



- 20. Curb inlets, manholes and catch basins shall be channeled as directed. Toos inlets and catch basins shall be adjusted with the final slope of the road surface.
- 22. On-site sidewalks are designed to meet current accessibility standards. It is strongly recommended that the Contractor review the proposed sidewalks and construct the work so not to create a "pinch point" with respect to the elevations due to construction tolerances with the final elevations. Note the following information:

Sidewalks are to have a cross-slope of less than 2%. Lead slope shall not exceed 5% or it is considered a ramp. Changes in directions shall have an area of 2% or less in all directions whenever

Ramp: A ramp is a section of sidewalk with a lead slope greater than 5% and less than 8.33%. Handralis are required on both sides of ramps with an elevation change of greater than 6°. No section of sidewalk shall exceed 8.33%. A ramp may not exceed 30° in length without a landing area.

- Where it is necessary to disturb pavements or drives, the pavement shall be saw cut in neat straight lines. The depth of the saw shall be at least 4 inches. Existing asphalt or concrete shall be replaced to a thickness equal or greater than original. Aggregate base shall be replaced if needed.
- Erosin control measures in accordance with the requirements of the State of Tennessee. The Contractor shall provide sediment control at all ports where water leaves the project, robuting waterways, ordered shall be for low and some seven. The Contractor shall provide selequide shalling of the work sees at all filter to consider with evolution control produces. Disturbed sees that remain ununcles for 1 days shall be seeded. Other extended controls all are alreaded shall be materialled until expenditure of the control of the control of the control of the biopropay defined feeders all the condition for the other shall be responsible for the mount of all biopropay defined feeders all the condition for the other shall be responsible for the mount of all the propagate shall reduce as the condition for the other shall be responsible for the mount of all the propagate shall reduce as the condition for the other shall be responsible for the mount of all the propagate shall reduce as the condition for the other shall be responsible for the mount of the condition of the conditi
- Submittals shall be provided to the Engineer electronically for review and comment. The Engineer shall respond within 5 business days.
- The Contractor shall maintain a set of as-builts on site. Once the project is complete, the as-built set shall be delivered to the Owner.
- 28. Contractor is responsible for verifying all quantities

#### PROJECT TEAM

Owner/Developer Woodbury Crossing Limited Partnership Attn. Connor Swartz 500 S. Front Street, 10th Floor Columbus, OH 43215 614.396.3200

Surveyor: Civil & Environmental Consultants, Inc. 2704 Cherokee Farm Way Ste 101 Knoxville, TN 37920 865.977.9979

Shield Engineering, Inc.

300 Forestal Dr. Knoxville, TN 37918 865.544.5959

PCI Design Group, Inc. 500 S. Front Street, Suite 975 Columbus, OH 43215 614.396.3265

Design Architect: Bernard L. Weinstein & Associates 95 White Bridge Rd Nashville, TN 37205 615.352.7151

#### Mapping Notes

Boundary and existing conditions survey provided by:

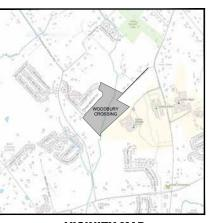
2704 Cherokee Farm Way Ste 101

Chadan Engineering, Inc. assumes no responsibly for the accuracy and/or completeness of the provided surveying and mapping information nor any errors or omissions resulting from missing or inaccurate data.



#### **LOCATION MAP**





#### **VICINITY MAP**

Scale: 1" = 1000'



#### State Map

#### DRAWING INDEX

Sheet CS Cover Sheet Sheet C001 Existing Conditions & Demolition Plan Sheet C100 Overall Site Plan Sheet C101 Enlarged Site Plan Site Details Sheet C102 Sheet C103 Site Details Sheet C200 Overall Site Grading Plan Sheet C201 Enlarged Site Grading & Drainage Plan Sheet C202 Basin Information

Sheet C203 Road Profiles Sheet C204 Site Profile Sheet C205 Site Sections Sheet C300 SWP3 Phase I Sheet C301 SWP3 Phase II Sheet C302 SWP3 Phase III

Sheet C303 Erosion & Sedimentation Control Details Sheet C400 Sanitary Sewer Plan & Profile Sheet C401 Sanitary Specifications & Details Sheet C402 Lift Station Details

Waterline Plan & Profile Sheet C404 Waterline Plan & Profile Sheet C405 Waterline Specifications

Sheet C406 Waterline/Force Main Specifications & Details

6-SA-20-C 6-A-20-UR Revised: 5/26/2020

MORTHEAST KNOY LITH ITY DISTRICT Ann Acuff President Joe Longmire Vice Pres Les Spitzer Secretary

VARIANCES REQUIRING PLANNING COMMISSION APPROVAL:

a. Reduction of vertical curve K value from 25 to 12, Edwards Place Blvd at Sta 0+49
b. Reduction of vertical curve K value from 25 to 12, Edwards Place Blvd at Sta 1+48.3

ALTERNATIVE DESIGN STANDARDS REQUIRING PLANNING COMMISSION APPROVAL:
a. Reduction of horizontal curve radius on Lawgiver Circle for 250 feet to 100 feet at Sta 0+

CHADAN

#### **FOR PERMIT PURPOSES**

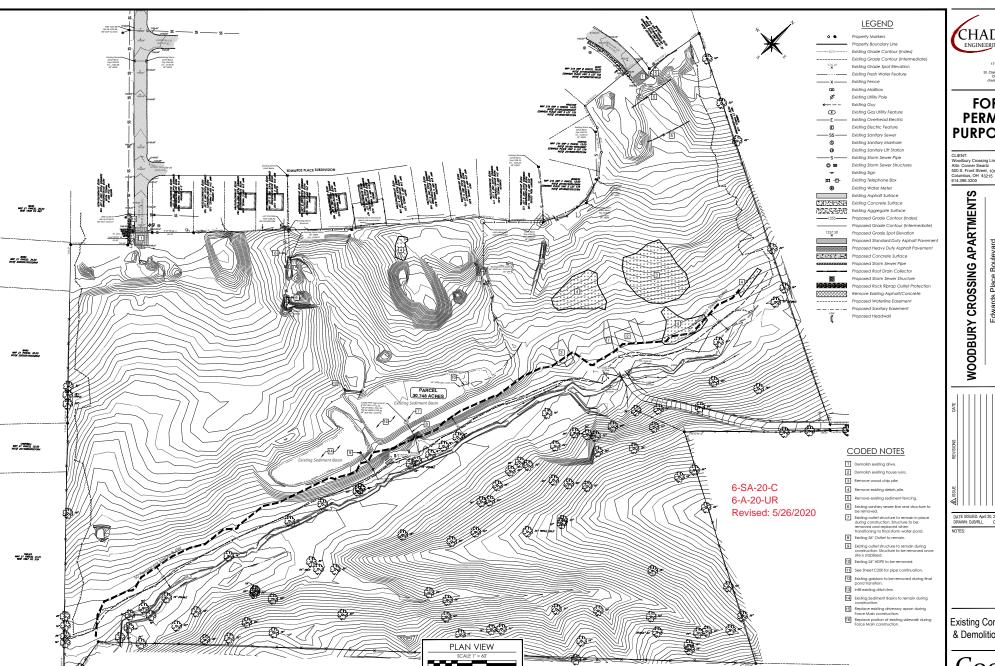
500 S. Front Street, 10th Floor

Columbus, OH 43215 614.396.3200

**WOODBURY CROSSING APARTMENTS** Edwards Place Boulevard Sorryton, Knox County, Tennes



Cover Sheet



CHADAN ENGINEERING, INC.

#### **FOR PERMIT PURPOSES**

CLIENT: Woodbury Crossing Limited Partne Attn: Conner Swartz 500 S. Front Street, 10th Floor

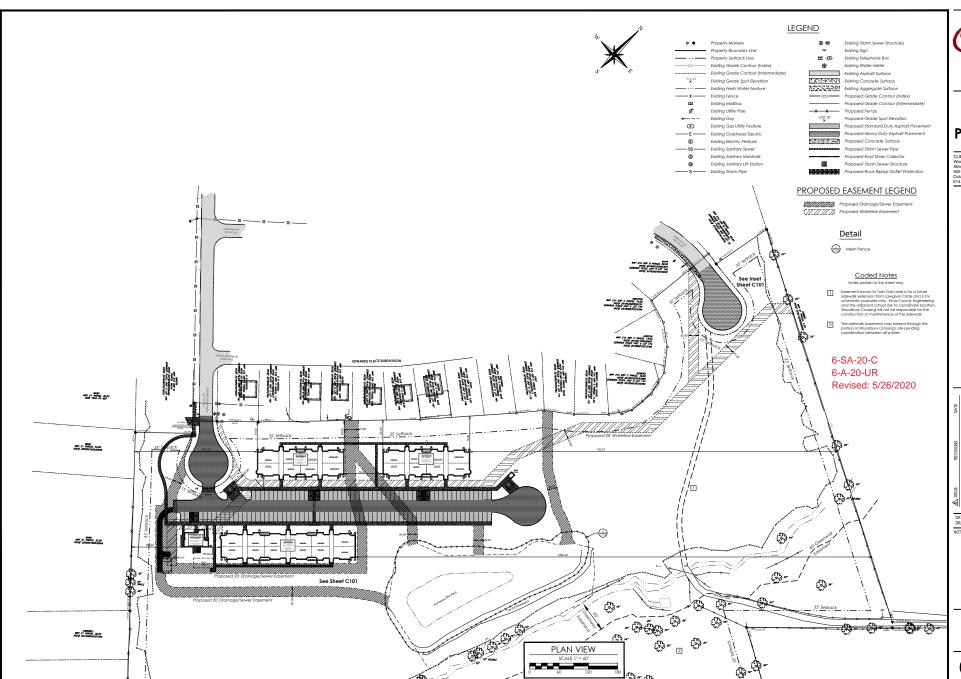
Edwards Place Boulevard Corryton, Knox County, Tennes



DATE ISSUED: April 20, 2020 DRAWN: DJB/RLL CHECKED: CG

**Existing Conditions** & Demolition Plan

Cooı





171 West Main Street P.O. Box 695 St. Clairsville, Ohio 43950 Office: 304.845.8480 charlaneorineering.com

#### FOR PERMIT PURPOSES

CLIENT: Woodbury Crossing Limited Partnership Attn: Conner Swartz 500 S. Front Street, 10th Floor Columbus, OH 43215

Attn: Conner Swartz
S00 S. Front Street, 10th Floor
Columbus, OH 43215
614.396.3200

WOODBURY CROSSING APARTMENTS

Edwards Place Boulevard

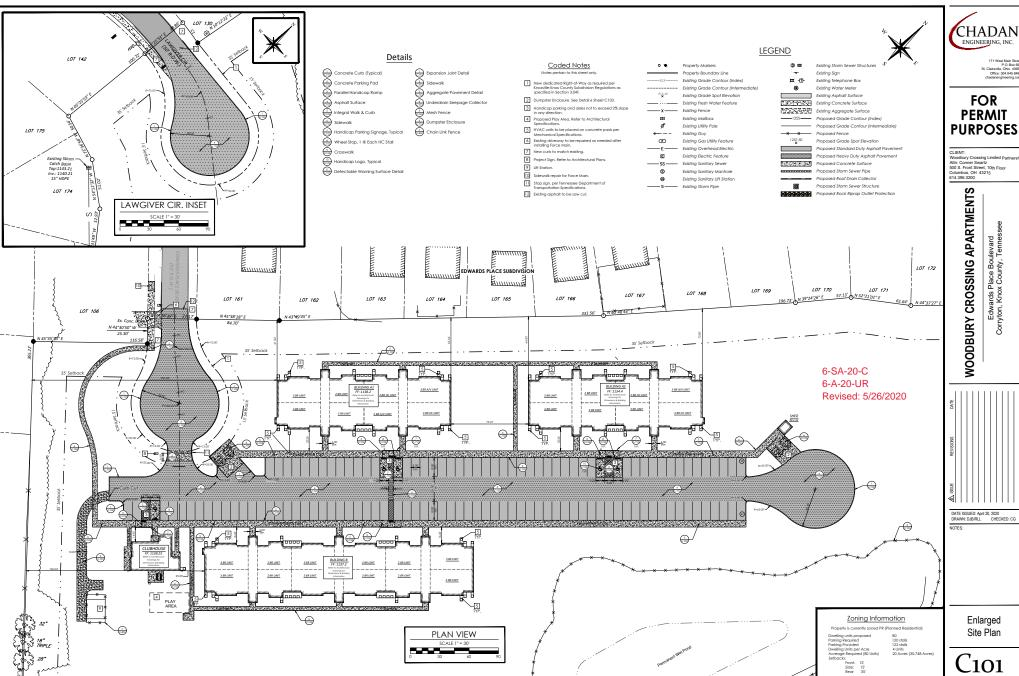
Corryton, Knox County, Tennessee



DATE ISSUED: April 20, 2020 DRAWN: DJB/RLL CHECKED: CG

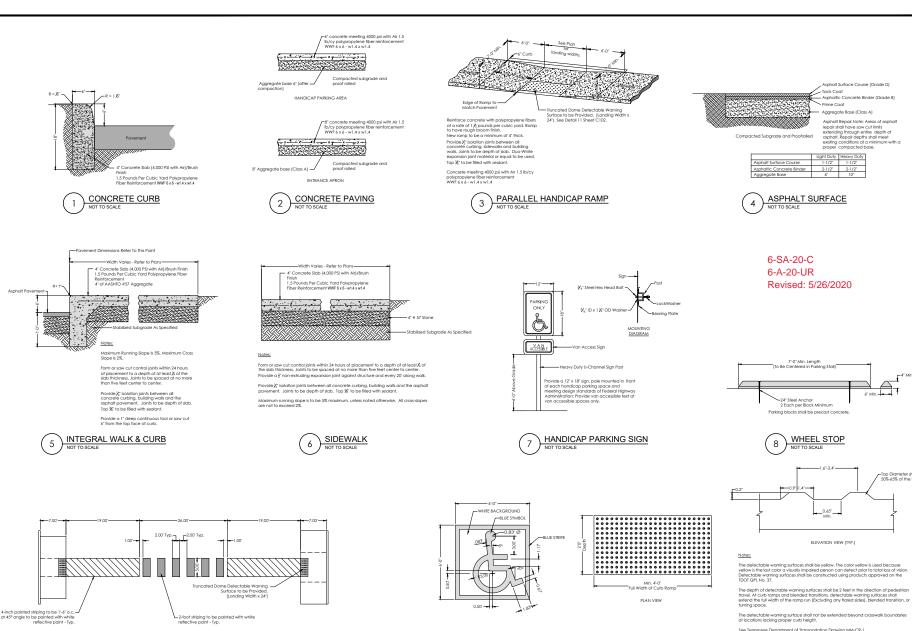
> Overall Site Plan

C100



CHADAN

## **PURPOSES**



HANDI-CAP LOGO

**CROSSWALK** 

CHADAN ENGINEERING, INC.

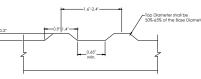
#### **FOR PERMIT PURPOSES**

CLIENT: Woodbury Crossing Limited Partnership Attn: Conner Swartz 500 S. Front Street, 10th Floor

Columbus, OH 43215 614.396.3200

**WOODBURY CROSSING APARTMENTS** 

Edwards Place Boulevard Corryton, Knox County, Tennes

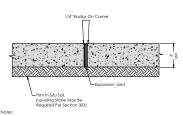


See Tennessee Department of Transportation Drawing MM-CR-1.

DETECTABLE WARNING SURFACE DETAIL

Site Details

DATE ISSUED: April 20, 2020 DRAWN: DJB/RLL CHECKED: CG



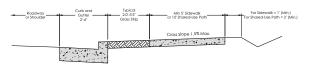
operation (with use the elected \$5 to \$0 leet open depending on troopwers (with making oral reset to mothor cuts expressed post where elevents its odd leet on open control, or an elected to the forgineer where the proposed idenvitik is no contact with the direct return, on building lines produced of steen interactions, where works lead to how or other entractice and any other locations where stresses may develop. The cost of all expansion joints is to be included in the unit price bid for the proposed sidewolf.

When leaving a square opening in the sidewalk, the length of the side of the square opening should be equal to the diameter of the fixed object plus 16 inches. It will be bordered by half inch expansion joint.

When new sidewalk is placed adjacent to existing sidewalk the Contractor shall correct all abrupt changes and slopes to provide a smooth transition from the limit of construction to existing pedestrian focility.

See Tennessee Department of Transportation Drawing MM-SW-1.





#### TYPICAL SIDEWALK CROSS SECTION WITH GRASS STRIP

Always place sidewalk as far away from the travelled way when possible. For specifications see 'Standard' Specifications for Road and Bridge Construction' of the Tennessee Department of Transportation.

Where it becomes necessary to remove parts of existing concrete sidewalks or ramps, the resulting edges shall be out to a nead line, and any offsets in such lines shall be made at right angles. Sidewalk width do not include the six inch cut width of proposed top of cuts.

Maximum sidewalk cross slope is 1.5%. All sidewalls shall have a broom firsh and shall be 4" trick unless the plans call for 5" fisciness. The concrete shall be Class "A" of 300 PSL At cost to be included in term No.701 -0.11 Cl., Concrete Sidewalk (F), S.F. Concrete joint material to be flush with the sidewalk surface, one inch preformed filter in accordance with Section 2005 of the Standard Septicifications.

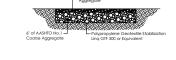
Longitudinal joint markings will not be required on sidewalks that are 5 feet or less in width.

One longitudinal joint marking will be required on sidewalks over 5 feet but less than 9 feet in width. Two longitudinal joint markings will be required on sidewalks over 9 feet but less than 12 feet in width.

Transverse joint markings are to be made to form blocks as nearly to square as practical

THIS DETAIL ONLY APPLIES TO SIDEWALK WITHIN THE RIGHT-OF-WAY.





AGGREGATE PAVEMENT DETAIL

LINE POST CAP-



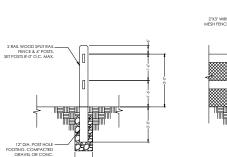
UNDERDRAIN SEEPAGE COLLECTOR

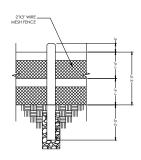
- 6" COMPACTED GRAVEL UNDER CONC. FOOTING

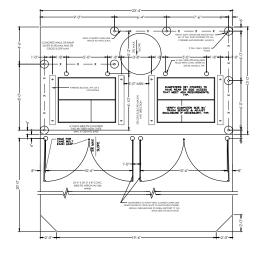
4" OR 6" DIA. STEEL PIPE GUARD FILL W/ CONC.; PAINT YELLOW

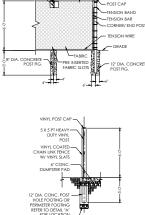
PERIMETER FOOTING REFER TO DETAIL "A" FOR LOCATION

3" DIA. PAINTED GALV. FENCE POSTS











6-SA-20-C 6-A-20-UR Revised: 5/26/2020

DUMPSTER ENCLOSURE



#### **FOR PERMIT PURPOSES**

CLIENT: Woodbury Crossing Limited Partnership Attn: Conner Swartz 500 S. Front Street, 10th Floor

Columbus, OH 43215 614.396.3200

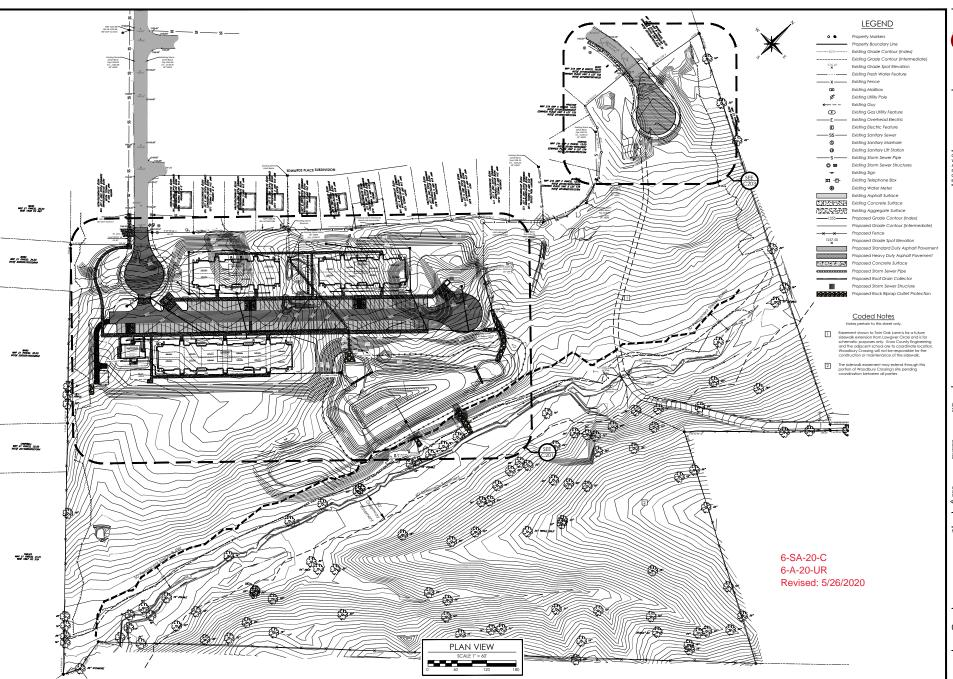
**WOODBURY CROSSING APARTMENTS** 

Edwards Place Boulevard Corryton, Knox County, Tennes

DATE ISSUED: April 20, 2020 DRAWN: DJB/RLL CHECKED: CG

Site Details

MESH FENCE



CHADAN ENGINEERING, INC.

#### **FOR PERMIT PURPOSES**

CLIENT: Woodbury Crossing Limited Partner Attn: Conner Swartz 500 S. Front Street, 10th Floor

Columbus, OH 43215 614.396.3200

Edwards Place Boulevard Corryton, Knox County, Tennes

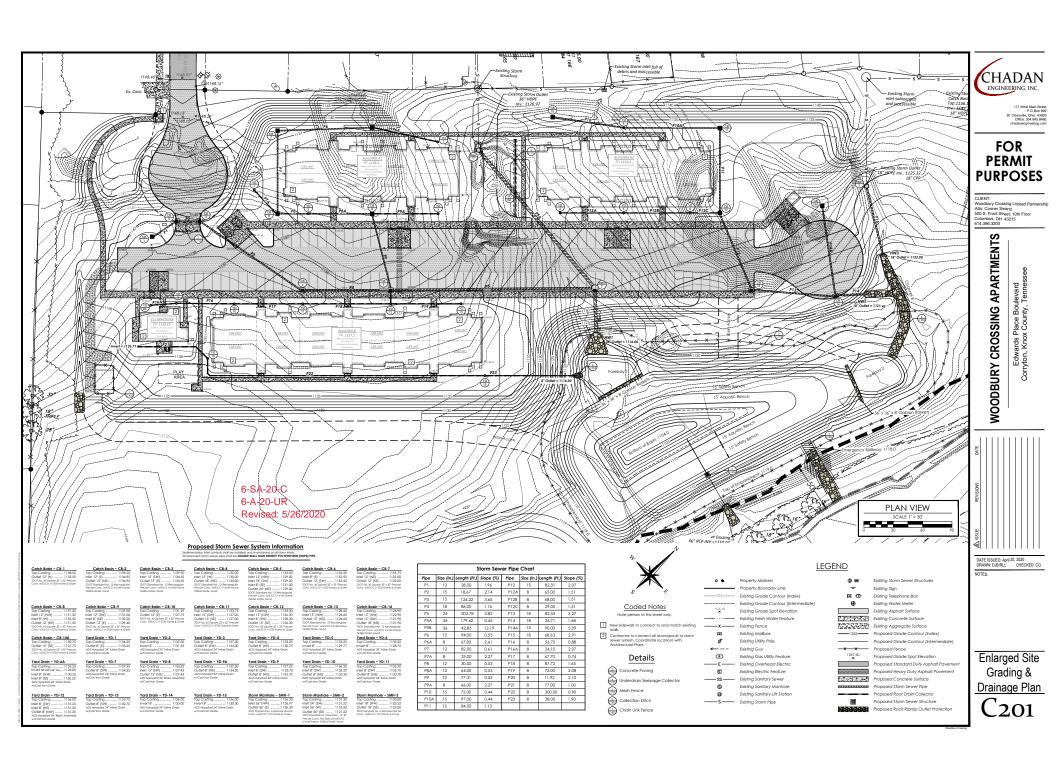
WOODBURY CROSSING APARTMENTS

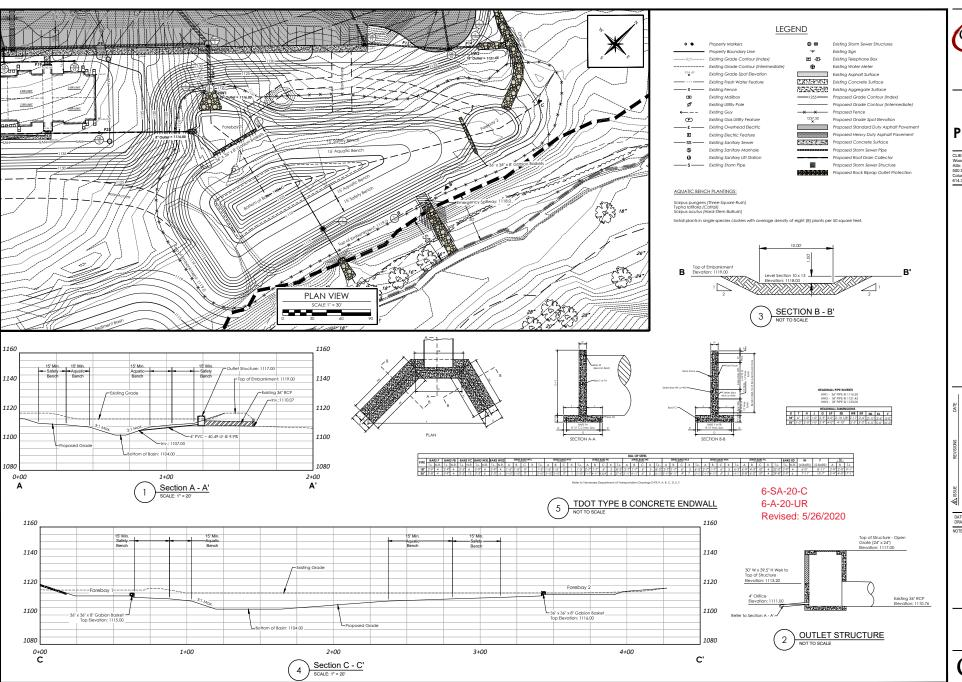


DATE ISSUED: April 20, 2020 DRAWN: DJB/RLL CHECKED: CG

Overall Grading Plan

C200







#### **FOR PERMIT PURPOSES**

CLIENT: Woodbury Crossing Limited Partner Attn: Conner Swartz 500 S. Front Street, 10th Floor

Columbus, OH 43215 614.396.3200

WOODBURY CROSSING APARTMENTS

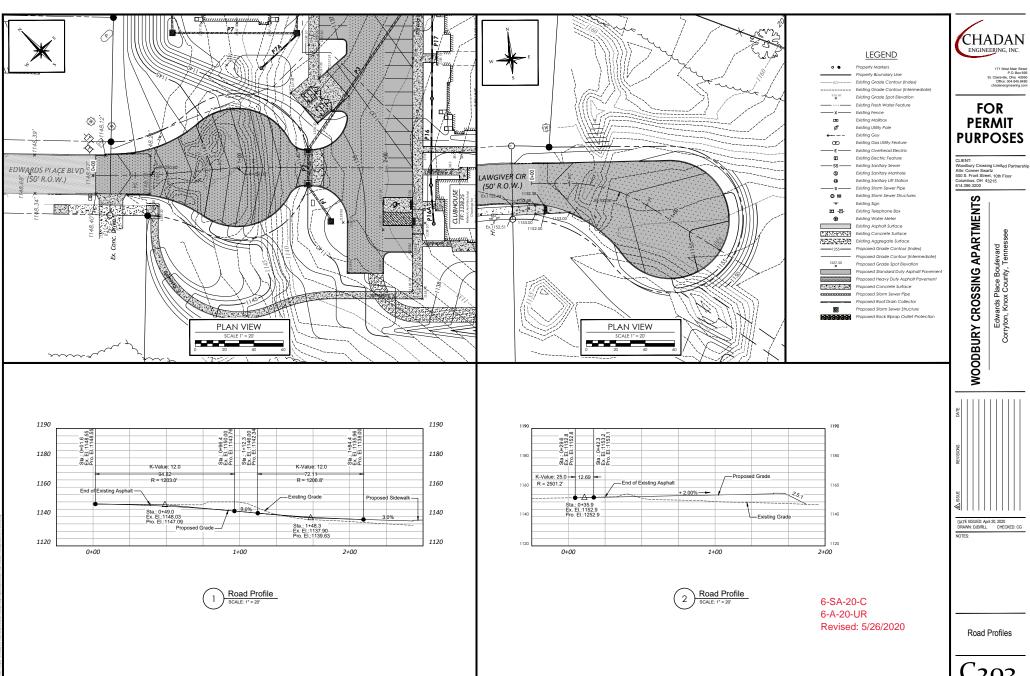
Edwards Place Boulevard Corryton, Knox County, Tennes



DATE ISSUED: April 20, 2020 DRAWN: DJB/RLL CHECKED: CG

Basin Information

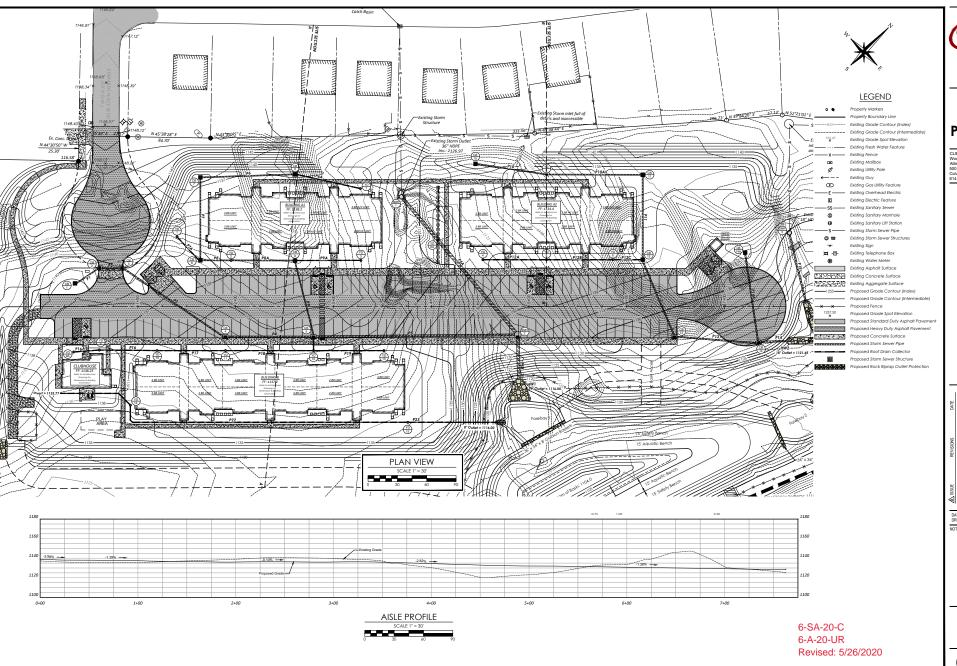
C202



CHADAN ENGINEERING, INC.

## **PERMIT**







#### **FOR PERMIT PURPOSES**

CLIENT: Woodbury Crossing Limited Par Attn: Conner Swartz 500 S. Front Street, 10th Floor


Columbus, OH 43215 614.396.3200

WOODBURY CROSSING APARTMENTS

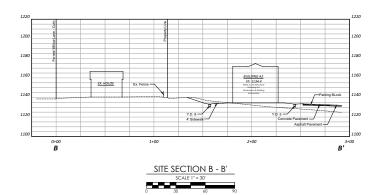
Edwards Place Boulevard Corryton, Knox County, Tenness

DATE ISSUED: April 20, 2020 DRAWN: DJB/RLL CHECKED: CG

Site Profile







CHADAN ENGINEERING, INC.

## FOR PERMIT **PURPOSES**

CLIENT: Woodbury Crossing Limited Partner Attn: Conner Swartz 500 S. Front Street, 10th Floor Columbus, OH 43215 614.396.3200

WOODBURY CROSSING APARTMENTS

Edwards Place Boulevard Corryton, Knox County, Tenness

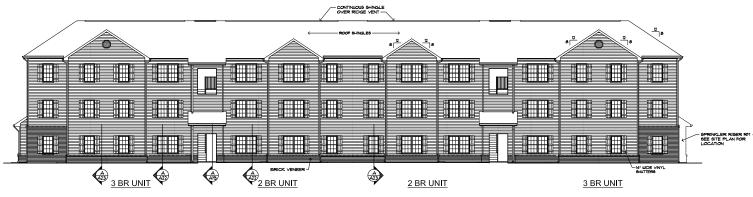
DATE ISSUED: April 20, 2020 DRAWN: DJB/RLL CHECKED: CG NOTES:

Site Sections

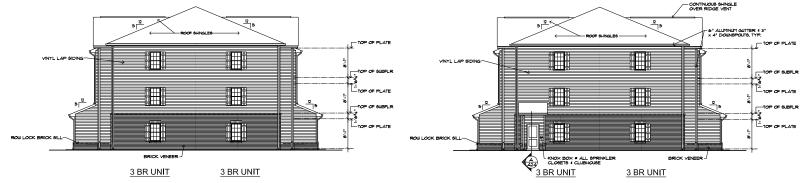
C205

6-SA-20-C 6-A-20-UR Revised: 5/26/2020



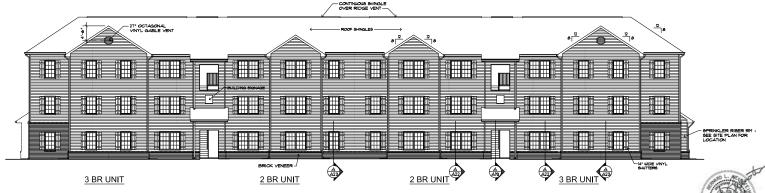


#### **BUILDING A1 & A2 NORTHWEST ELEVATION**



#### BLDG A1 & B NORTHEAST / **BLDG A2 SOUTHWEST ELEVATION**

BLDG A2 NORTHEAST & BLDG B SOUTHWEST / BLDG A1 SOUTHWEST ELEV. OPPOSITE HAND

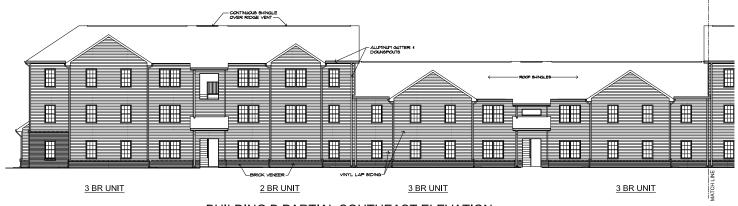


6-SA-20-C 6-A-20-UR Revised: 5/26/2020

**BUILDING A1 & A2 SOUTHEAST ELEVATION** 

3 BR UNIT





#### **BUILDING B PARTIAL SOUTHEAST ELEVATION** SCALE: 1/8" = 1'-0"



3 BR UNIT

#### **BUILDING B PARTIAL NORTHWEST ELEVATION** SCALE: 1/8" = 1'-0"

3 BR UNIT

# SCALE: 1/8" = 1'-0" VINYL LAP SIDING MATCH LINE

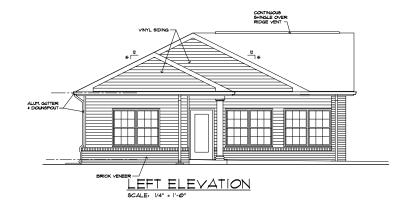
6-SA-20-C 6-A-20-UR 4/20/2020

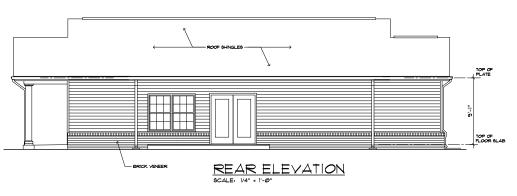
> **BUILDING B PARTIAL NORTHWEST ELEVATION** SCALE: 1/8" = 1'-0"

2 BR UNIT



6-SA-20-C 6-A-20-UR 4/20/2020

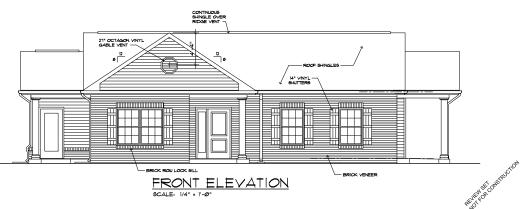




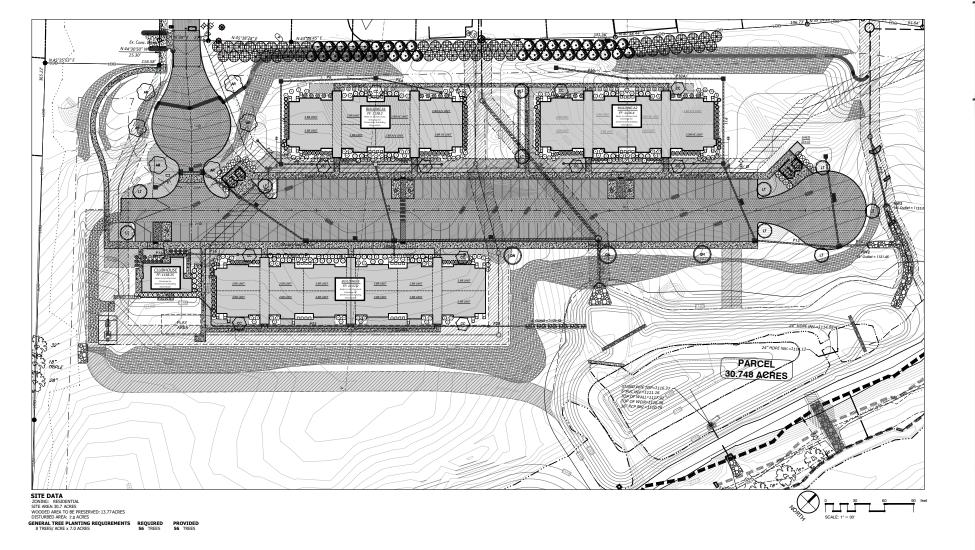


RIGHT ELEVATION

9CALE: 1/4" = 1'-0"



Heibert+Ball



6-SA-20-C 6-A-20-UR Revised: 5/26/2020

ES N E Ш ANDSCAP

Heibert+Ball LAND DESIGN 1894 Gen. Geo. Patton Di Suite 400

00. OR(

DATE: (

L1.1

LANDSCAPE NOTES:

- NOOUNCE NOTES.

  Contractor responsible for locating and protecting all underground utilities prior to digging.
  Contractor responsible for protecting existing trees from damage during construction as shown on plans.
  Contractor to install 6" minimum depth of clean, frable topool at all planting beds and lawn areas prior to

- Contractor in exponsible for protecting existing levels from damage during construction is shown on plans.
   Contractor in existed in minimum depend or clear, histole begod at all planting beat and some areas prior to all planting beat of some areas prior to all planting beat or shown are supported and area between the planting areas to be killed and reviewed and area between dark and an existence of all colors and others larger than 1 inch in dismateler poor to planting shruton or larger god. Landscape all colors and others larger than 1 inch in dismateler poor to planting shruton or larger god. Landscape and colors are planting shruton or larger god. Landscape and colors are planting shruton or larger god.
   Any existing passes distantion dam orgonization to be table governow, expended and replaced. All the makes and inderfision be required to the planting shruton organization and the planting shruton organization and shruton organization.
   Sol to be besident of between the feature and line requirements and distributed prior in lying god.
   Sol to be besident of between the feature and line requirements and distributed prior in lying god.
   All bod to be delivered in largest critic solublish. Birth exhibit port god installable and makes the soluble and the soluble and the soluble so

- immediately.

  14. All trees and shrubs shall be coordinated with lighting plan prior to installation.
- All brees and structs were occurrence were rigarrang pour prior to resease.
   All shrubes to be 5 back of cuts.
   All structs to be 5 back of cuts.
   All structs on the 5 back of cuts.
   All structs or be 5 back of cuts.
   All structs or structs or structs or structs or structs or structs or structs.
   All structs or structs or structs or structs or structs.
   All structs or structs or structs.

Refer to all written specifications, atthree to Firen and Specifications for all phases of work. When yet all all by carbon in the field before work begins. Repair damped utilities to owners satisfaction afro additional cost. When the second of the se SUBSTITUTION NOTE:

1. Revariements shown are per the City Zoning Ordinance. Substitutions are not allowed unless

sipproved by the Liny ward intensity flow Lanu Lineau Lineau.

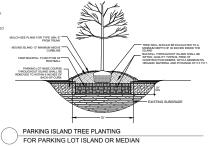
TO AVIDIO DVERHADA USHIF FOLE CONFLICTS.

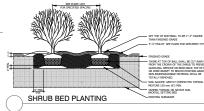
In the event proposed caregy trees are in conflict (within 10) with proposed or existing light pole locations, the landscape contractor shall stop work and contact Heibert -Ball Land Design immediately for coordination and field adjustment.

TO AVOID OVERHEAD UTILITY CONFLICTS: In the event proposed canopy trees are in conflict (within 25) with proposed or existing overhead utility locations, the landscape contractor shall stop work and contact Heibert+Ball Land Design

immediately for coordination and field adjustment.

Interesting to control below the second to t





12. Install all plant material in accordance with all local codes and ordanices. Obtain any required permits receivably to complete the work.

In the control of the contro SET TOP OF ROOTBALL 2"-4" ABOVE FINISHED GRADE TOP OF MAIN ORDER ROOTS (THE ROOT/TRUINK FLARE) SHALL BE VISIBLE AND SHALL BE NO LOWER THAN (2") INTO THE SOIL. MULCH: SEE PLAN FOR TYPE MULCH SHALL BE A HINNMUM OF (6") FROM TRUNK.

NOTES:

1. REMOVE ALL STRING BJOR WISE WANTED AROUND TRUNK.

2. REMOVE ALL STRING ROPES, ROPE, BJOR STRINGS USED TO LIFT THE ROOTBALL.

P-NO-12

PLANT STANDARDS.

The standards set forth in "American Standard for Nursery Stock" represent general guideline specifications only and will constitute minimum quality requirements for plant material. All plants must meet minimum size noted at the materials schedule. And meet the characteristics stated on the drawing. All material installation of the list MUST meet or exceed these specifications. Any plants of the drawing. All material installation of the list MUST meet or exceed these specifications.

b. One fork is less than 22 the diameter of the dominant fork.
c. The top 1,0 of the smaller fork is removed at the time of planting.
3. No branch is greater than 2,2 the diameter of the trunk directly above the branch.
4. The trunk and of major branches shall not fouch.
5. Several branches are larger in diameter and obviously more dominant.
6. Ranching holds is more horizonath than vertical, and no branches are oriented nearly.

6. Bindriching habit is more horizontal than venture, and is use in use as a security received to the time. Vertical to the time venture is the security of the venture of the time venture is the control of the venture of the venture is venture in the venture is venture in the venture is venture in the venture is venture in the venture is venture in the venture in the venture in the venture is venture in the venture in the venture is venture in the venture in the venture is venture in the venture in the venture in the venture is venture in the venture in the venture in the venture is venture in the venture in the venture in the venture is venture in the venture in the venture in the venture is venture in the venture in the venture in the venture is venture in the venture in the venture in the venture in the venture is venture in the venture in the venture in the venture is venture in the venture

Refer to all written specifications; adhere to Plans and Specifications for all phases of work.

6. Partes shall meet specifications. Rock balls shall meet or exceed size standards as set forth by American Standards for Namey Stock. Man leasters of all trees shall fream shall called a final shall be set and primari packed with specified must in the depth incided or classings.

7. Mustry plant plant set primaring beds with specified mustrin is the depth incided on chawings.

8. Discard any married which thurs be once or decidates within 5 days after planting. Replace immediately with approved specified material at no additional cost.

8. Maintain all plant material and souther until project is accepted in full by the Clipt.

11. Guarantee all soorhemathip and materials for a period of 1 calendar year.

12. Install all plant material in accordance with all local codes and or dimenses. Obtain any required

shrubs not meeting these standards can be rejected at time of inspection structs not meeting meets standards can be rejected in the C or Special MEE SECTION ALL TRESS SHALL HAVE THE FOLLOWING CHAPACTERSTICS.

1. Decidous trees shall have one dominant single straight but wit with the lip of the leader on the main trulk in this data and the terminal but on the central leader is at the highest point on the bee.

2. The sky with briefled turks are acceptable if all the following conditions are met:

3. The lok occurs in the upper 12 of the tree.

3. The lok occurs in the upper 12 of the tree.

3. The lok occurs in the upper 12 of the tree.

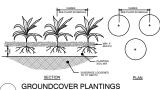
10- Roci Marinesca - Marki Sala statute on DEFRICENCIA SI AND ACCEPTED.
1 To debasic on 25% of branches in Control of the Cont

Included bark
 Major Branches touching
 Asymmetrical branching

PLANTING NOTES:

DECIDUOUS TREE PLANTING

ZX ROOT BAI DIAMETER



GROUNDCOVER, GRASSES, AND PERENNIALS

PLANT SCHEDULE

{ AR }

(00)

(I)

(°N)

0

⊚

**(H)** 

0

 $\oplus$ 

 $\oplus$ 

0

0

 $\oplus$ 

0

₩

6.084 sf

GROUND COVERS

Turf Sod / Drought Tolerant Fescue Blend SEED AND STRAW ALL DISTURBED AREAS. SOD TO BE PRICED AS AN ADD. ALTERNATE IN AREAS SHOWN

Faxus x media "Densiformis" / Dense Yew Full; Dense Form

OTANICAL / COMMON NAME

PLAN NOTES:

1. ALL LANGSCAPE BEDS SHALL BE NEATLY TRENCHED WITH A BED EDGE AND HAVE 3" MINIMUM DEPTH OF PINE STRAW MULCH.

2. ALL TREES AND SHRUBS SHALL BE COORDINATED WITH LIGHTING PLAN PRIOR TO INSTALLATION.

3. ALL AREAS OF DISTURBANCE SHALL BE SEEDED WITH TREEL IT TALL TRECUE UNLESS OTHERWISE STATED

Acer rubrum "October Glory" / October Glory Maple 5' Olear Trunk. Single, Straight Central Leader. Full Upewe Branching, Even Branching, See Tree Specifications. MATO-BED October Canademis / Eastern Redbud 4' Olear Single Trunk. Evenly Branched. Full Symmetrcal Crown. See Tree Specifications

lex opaca / American Holly Full to Base. Full Dense Form. See Tree Specifications

Liriodendron tulipifera / Tulip Poplar 5' Clear Trunk. Single; Straight Central Leader. Full Upswept Branching. Even Branching. See Tree Specifications.

Quercus nuttallii / Nuttall Oak 6' Clear Trunk. Single; Straight Central Leader. Evenly Branched. Full Symmetrcal Crown. See Tree Specifications.

Abelia x grandiflora "Rose Creek" / Rose Creek Abelia Full; Dense Form; Well Rooted

-lydrangea paniculata "Limelight" / Limelight Hydrangea Full; Dense Form

lex x meserveae "Blue Princess" TM / Blue Princess Holl Full; Dense Form. Upright Growth. 1 Male

vliscanthus sinensis "Adagio" / Adagio Eulalia Gras Full. Heavy. Well Rooted

Nepeta x faassenii "Walkers Low" / Walkers Low Catmint

Prunus laurocerasus "Chestnut Hill" / Chestnut Hill Laurel Full Form. Well Matched

F3 Containe

Contain

Buxus x "Green Velvet" / Green Velvet Boxwood Full; Dense Form. Unsheered

lex crenata "Hoogendorn" / Hoogendorn Full; Dense Form; Well Rooted

Full: Heavy: Well Rooted

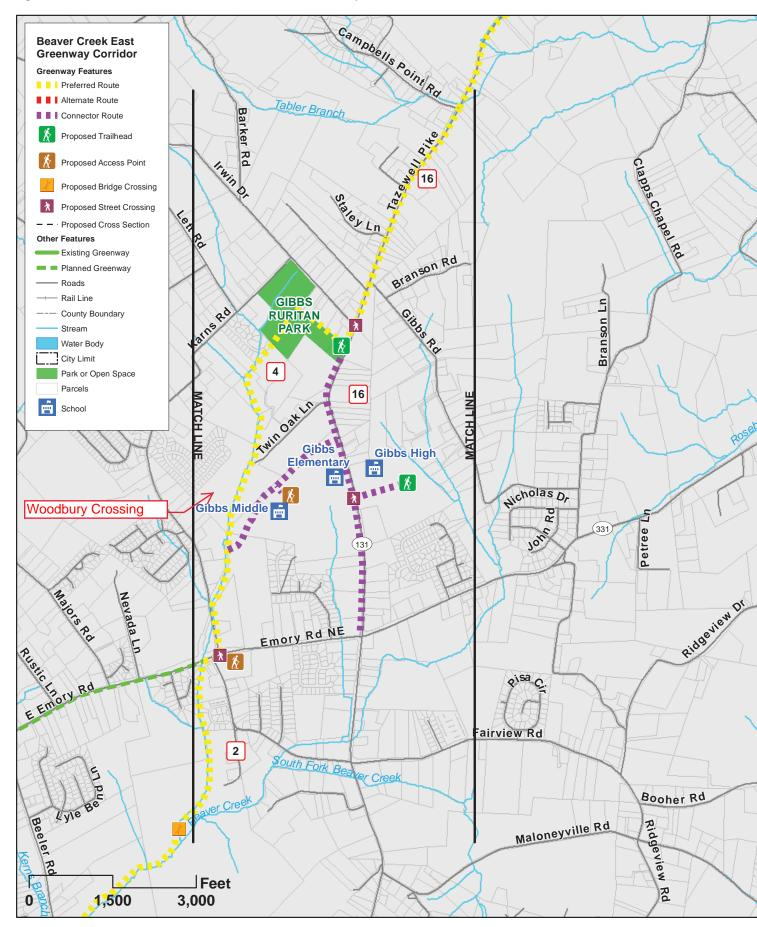
BOTANICAL / COMMON NAME

Matched Thuja standishii x plicata "Green Giant" / Green Giant Arborvitae Full to Base. Full Dense Form. See Tree Specifications

6-SA-20-C 6-A-20-UR

Revised: 5/26/2020

Figure 4-3. Beaver Creek East: East of Beeler Road to Campbells Point Road





## DEVELOPMENT REQUEST

#### DEVELOPMENT SUBDIVISION ZONING Development Plan Concept Plan Plan Amendment Planned Development | Final Plat Rezoning 🔏 Use on Review / Special Use WC Woodbury Crossing Limited Partnership Applicant Name Affiliation 4/20/2020 **CORRESPONDENCE** All correspondence related to this application should be directed to the approved contact listed below. ☐ Applicant ☐ Owner ☐ Option Holder ☐ Project Surveyor ■ Engineer ☐ Architect/Landscape Architect Charles Garvick Chadan Engineering, Inc. Name Company PO Box 692 St. Clairsville Ohio 43950 Address City State Zip 740-449-2194 cmgarvick@chadanengineering.com Phone Email **CURRENT PROPERTY INFO** People Bank of the South PO Box 1221, LaFollette TN 37721 Owner Name (if different) Owner Address Owner Phone 7605 Twin Oaks Lane, Corryton, TN 37721 021 00203 Property Address SE termin is of Edwards Place Blod., Parcel ID Edwards Place SD, Thompson School Road SE of Thumpson School Rd. 30.748 Acres General Location Tract Size **Knox County** PR (Planned Residential) < 4 du/ac Jurisdiction (specify district above) ☐ City **■** County Zoning District Worthaut County Planning Sector Sector Plan Land Use Classification Growth Policy Plan Designation No **HPUD** NKUD

Sewer Provider

Water Provider

Septic (Y/N)

### **REQUEST**

DEVELOPMENT	Development Plan (**) Use on Review / Special Use  Residential   Non-Residential  Home Occupation (specify):  Other (specify): 80 unif multi-dwelling development				
SUBDIVISION	<ul> <li>□ Proposed Subdivision Name</li> <li>□ Parcel Change</li> <li>□ Combine Parcels</li> <li>□ Divide Parcel</li> <li>□ Other (specify):</li> <li>□ Attachments / Additional Requirements</li> </ul>				
SONING	□ Zoning Change: Proposed Zoning □ Plan Amendment Change: Proposed Plan Designation(s)  Proposed Density (units/acre) Previous Rezoning Requests □ Other (specify):				
STAFF USE ONLY		nce Request		11 ?74 <i>9</i> 9	TOTAL:
A (	AUTHORIZATION By signing below, I cer applicant Signature 514-396-3200 hone Number taff Signature	tify I am the property own  Jeffrey Woda  Please Print  jwoda@wodagrou  Email  Widnes Reyn  Please Print	ıp.com		Trepresentative.

