

CITY OF KNOXVILLE CLOSURE OF PUBLIC RIGHT-OF-WAY

FILE #: 12-A-22-SC

AGENDA ITEM #: 7

AGENDA DATE: 12/8/2022

APPLICANT:	HOUSE TO HOME RENOVATION AND CONST	HOUSE TO HOME RENOVATION AND CONSTRUCTION, LLC		
TAX ID NUMBER:	109 N/A	View map on KGIS		
JURISDICTION:	Council District 1			
SECTOR PLAN:	South City			
GROWTH POLICY PLAN:	N/A (Within City Limits)			
ZONING:	RN-2 (Single-Family Residential Neighborhood), Overlay)	HP (Hillside Protection		
WATERSHED:	Tennessee River			
RIGHT-OF-WAY TO BE CLOSED:	Boggs Ave.			
► LOCATION:	Between Atchley Street and Sam Houston Street			
IS STREET:				
(1) IN USE?:	No			
(2) IMPROVED (paved)?:	No			
APPLICANT'S REASON FOR CLOSURE:	The road was never improved or completed by to the Knoxville engineering and Knoxville Pla informed there are no plans to further develop road would help enhance the 2 adjacent lots a buildable city lot which would further add to t	anning office, we were o the road. Closure of this and make 0 Boggs Ave. a		
DEPARTMENT-UTILITY REPORTS:	The City's Engineering Department, KUB and AT easements. TDOT and the City's Fire Departmen objections.			

STAFF RECOMMENDATION:

Approve closure of portion of Boggs Avenue that runs between Atchley Street to Sam Houston Street subject to any required easements, and because staff has received no objections.

COMMENTS:

- 1. This request is to close a portion of Boggs Avenue from Atchley Street to Sam Houston Street.
- 2. The adjoining properties for the street closure are zoned residential, RN-2.
- 3. Staff has received no objections from the general public.
- 4. The following departments and organizations had these comments:

- The City Engineering Department has no objections to close the above referenced right-of-way area. However, should this right-of-way be closed, the City will reserve easements for all drainage facilities and utilities, if there are any current facilities, located in or within five (5) feet of the property described herein. No easements are reserved if there are no current facilities within the closure area. If any existing facilities or utilities are found not feasible to the site development or use, they may be removed and relocated, subject to

AGENDA ITEM #:	7	FILE #: 12-A-22-SC	12/2/2022 11:17 AM	LIZ ALBERTSON	PAGE #:	7-1

City Engineering and/or other applicable easement holder review and approval.

- KUB: We have reviewed our records and, as far as we have been able to determine, KUB has no existing utility facilities located within the subject right-of-way and we have no objection to the requested closure. However, KUB does not release and hereby retains all easements and rights for existing facilities, whether or not identified in our research.

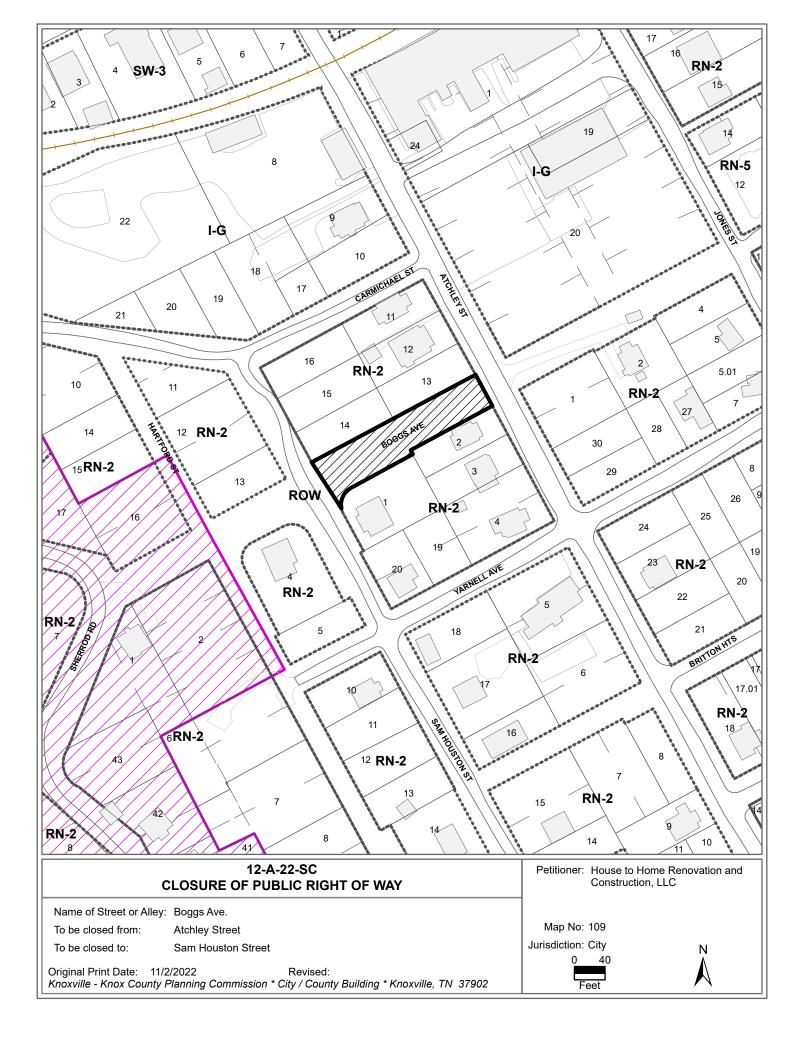
- AT&T has no comments.

- TDOT has no comments as this is not a state right-of-way.

- The Fire Department has no comments.

If approved, this item will be forwarded to Knoxville City Council for action on 1/10/2023 and 1/24/2023. If denied, Knoxville-Knox County Planning Commission's action is final, unless the action to deny is appealed to Knoxville City Council. The date of the appeal hearing will depend on when the appeal application is filed. Appellants have 15 days to appeal a Planning Commission decision in the City.

AGENDA ITEM #: 7	FILE #: 12-A-22-SC	12/2/2022 11:17 AM	LIZ ALBERTSON	PAGE #:	7-2





Memo

NOVEMBER 3, 2022

Knoxville Utilities Board Steve Borden, Regional Director, TN Dept. of Transportation Harold Cannon, Director, Department of Engineering Steve King, Department of Engineering Sonny Partin, Fire Marshall Shannon Sims, AT&T James W. Wagner, AT&T Ben Davidson, Department of Engineering Charlotte Goforth, Department of Engineering

From: Michelle Portier, Principal Planner, Knoxville-Knox County Planning

RE: REQUEST CLOSURE OF BOGGS AVE BETWEEN ATCHLEY STREET AND SAM HOUSTON STREET (12-A-22-SC)

Please give us the following information in writing regarding this proposed closure, adding any conditions you wish considered with this request:

- 1 Is there any present or anticipated future need for this street/alley which in your opinion would warrant retaining it for public use?
- 2 What present use does it serve?
- **3** What future use is anticipated?
- 4 If closed (vacated), would easements meet your needs?
- 5 If easement will meet needs, please state easements required.
- **6** If your department opposes vacating the ROW, please indicate the rationale.

This request will be considered by the Knoxville-Knox County Planning Commission on December 8, 2022. A map showing the street or alley in question is attached for your information.

PLEASE NOTE: Failure to reply to our office by Monday, November 21, 2022 will be considered as no objection by your agency.

C: Jeff Welch, Executive Director, Knoxville-Knox County Planning Attachment: Application





ROW Closures for December 2022 - 12-A-22-AC, 12-A-22-SC, and 12-B-22-SC

WAGNER, JAMES W <JW904s@att.com>

Thu, Dec 1, 2022 at 8:50 AM

To: Jessica Kitts <jessica.kitts@knoxplanning.org> Cc: Liz Albertson <liz.albertson@knoxplanning.org>, Whitney Warner <whitney.warner@knoxplanning.org>

Jessica,

Please see comments below.

12-A-22-SC AT&T does not have any facilities in this area.

12-A-22-AC AT&T does not have any facilities in this area.

12-B-22-SC AT&T does not have any facilities until we hit the KUB owned pole that is to the far east side of the affected area on Saint Paul St. It appears the pole and guy wires are outside of the shaded area, but would be hard to know for certain without a survey. If KUB does not have a problem with it then we will not either.

Thank you,

James W. Wagner

Manager Outside Plant Planning & Engineering Design

AT&T Technology Operations

AT&T – BellSouth Telecommunications, LLC

9733 Parkside Drive, Knoxville, TN 37922 o 865.297.0886 | m 865.360.9737 | jw904s@att.com

This email and any files transmitted with it are AT&T property, are confidential, and are intended solely for the use of the individual or entity to whom this email is addressed. If you are not one of the named recipients or otherwise have reason to believe that you have received this message in error, please notify the sender and delete this message immediately from your computer. Any other use, retention, dissemination, forwarding, printing, or copying of this email is strictly prohibited.

[Quoted text hidden]



ROW Closures for December 2022 - 12-A-22-AC, 12-A-22-SC, and 12-B-22-SC

Steve Borden <Steve.Borden@tn.gov> To: Jessica Kitts <jessica.kitts@knoxplanning.org> Fri, Nov 18, 2022 at 2:17 PM

Jessica,

Please find the following responses from Operations for the December 2022 ROW closure requests:

12-A-22-AC: Operations has no objections and/or comments.

12-A-22-SC: Operations has no objections and/or comments.

12-B-22-SC: Operations has no objections and/or comments.

Sincerely,

Steven M. Borden, P.E.

Director/Assistant Chief Engineer

TDOT – Region 1

as

From: Jessica Kitts <jessica.kitts@knoxplanning.org> Sent: Thursday, November 3, 2022 9:41 AM To: Sonny Partin <spartin@knoxvilletn.gov>; Tom Clabo <tclabo@knoxvilletn.gov>; Dori Caron <dori.caron@knoxplannking.org>; Christian Wiberley <Christian.Wiberley@kub.org>; Charlotte Goforth <cgoforth@knoxvilletn.gov>; Chris Howley <chowley@knoxvilletn.gov>; James Wagner <JW904s@att.com>; Steve Borden <Steve.Borden@tn.gov>; Michelle Portier <michelle.portier@knoxplanning.org>; Jeff Welch <jeff.welch@knoxplanning.org>; Ben Davidson <bdavidson@knoxvilletn.gov>; Steve King <sking@knoxvilletn.gov>; Jay Frazier <jf092g@att.com>

Subject: [EXTERNAL] ROW Closures for December 2022 - 12-A-22-AC, 12-A-22-SC, and 12-B-22-SC

*** This is an EXTERNAL email. Please exercise caution. DO NOT open attachments or click links from unknown senders or unexpected email - STS-Security. ***

[Quoted text hidden]

CITY OF KNOXVILLE



Engineering Benjamin D. Davidson, PLS Technical Services Administrator

November 17, 2022

Knoxville-Knox Planning City-County Building, Suite 403 Knoxville, Tennessee 37902

SUBJECT: Closure of right-of-way request portion of Boggs St Planning File # 12-A-22-SC

The City Engineering Department has no objections to close the above referenced right-of-way area. However, should this right-of-way be closed, the City will reserve easements for all drainage facilities and utilities, **if there are any current facilities**, located in or within five (5) feet of the property described herein. No easements are reserved if there are no current facilities within the closure area. If any existing facilities or utilities are found not feasible to the site development or use, they may be removed and relocated, subject to City Engineering and/or other applicable easement holder review and approval.

Sincerely,

Banjami D. Davider

Benjamin D. Davidson, PLS, Technical Services Administrator Technical Services/Department of Engineering Ph: 865-215-2103



November 8, 2022

Michelle Portier Knoxville-Knox County Metropolitan Planning Commission Suite 403, City-County Building Knoxville, Tennessee 37902

Dear Ms. Portier:

Re: Right-of-Way Closure Requests 12-A-22-SC

We have reviewed our records and, as far as we have been able to determine, KUB has no existing utility facilities located within the subject right-of-way and we have no objection to the requested closure. However, KUB does not release and hereby retains all easements and rights for existing facilities, whether or not identified in our research.

If you have any questions regarding this matter, please call me at (865) 558-2483.

Sincerely,

Christian Wiberley, PE Engineering

CGW

Electricity · Gas · Water · Wastewater



400 Main Street, Suite 403 Knoxville, Tennessee 37902 865-215-2500 www.knoxplanning.org

t

RIGHT-OF-WAY CLOSURE

Date Filed: 10/20/2022				
Name of Applicant: HOUSE T	O HOME RENO	VATION AND CC	NSTRUCTION	, LLC
Jurisdiction: City Council Distr	rict 1	Sector:		
Growth Policy Plan:				
Zoning District:				
File Number: 12-A-22-SC	Meeting Date:	12/8/2022	Fee Amount:	\$1,000.00

-1

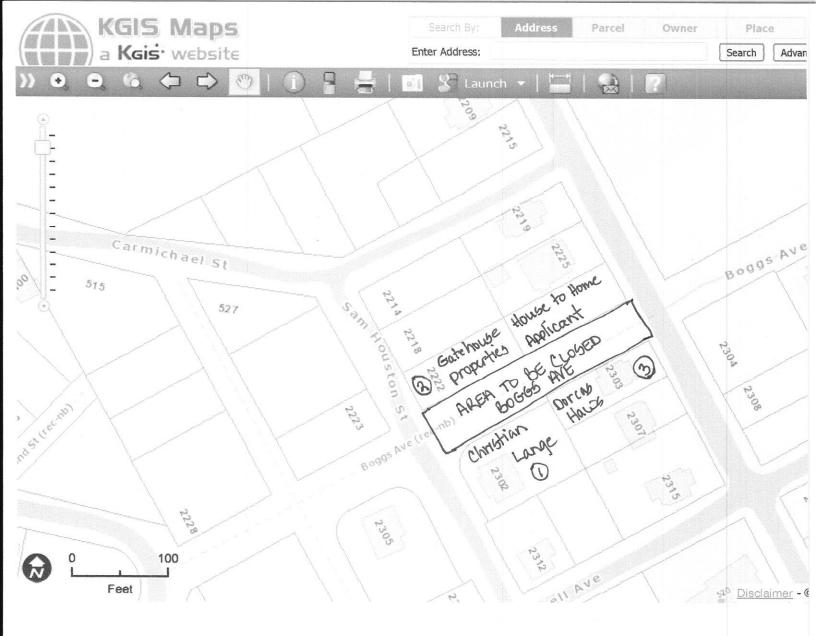
INFORMATION:					
Tax ID: 109 N/A	9 N/A Add'I. Tax ID Info.:				
Name of Right-of-Way: Boggs Ave.					
Type of Right-of-Way: Street					
Location of Right-Of-Way:					
BETWEEN (City Block or Lot, where appropriate): 2303 Atchle	əy St				
AND (City Block or Lot, where appropriate): 2302 Sam Houst	on St				
Is ROW in use (yes/no)?: No Is ROW i	improved (e.g. paved) (yes/no)?: No				
Reason for Closure: The road was never improved or completed by the city. Upon inquiries to the Knoxville engineering and Knoxville Planning office, we were informed there are no plans to further develop the road. Closure of this road would help enhance the 2 adjacent lots and make 0 Boggs Ave. a buildable city lot which would					
TO BE CLOSED:					
From: (Street, Alley, Other)	To: (Street, Alley, Other)				
Atchley Street	Sam Houston Street				
ALL CORRESPONDENCE RELATING TO THIS APPLIC	CATION SHOULD BE DIRECTED TO:				
Beverly Linkous House to Home Renovation and Construction, LLC					
154 Carrie Reagan Lane					
Knoxville, TN 37920 Telephone: 865-389-4545 F	ax: Email: housetohomeknox@gmail.com				
AUTHORIZATION OF APPLICATION:					
I hereby certify that I am the authorized applicant, representing ALL property owners involved in this request or holders of option on same, as listed on the next page of this form.					
Beverly Linkous House to Home Renovation & Construction, L Signature:					
Telephone: 865-389-4545 F	Fax: Email: housetohomeknox@gmail.com				
APPLICATION ACCEPTED BY: Missy Jones	10/25/2022 9:15:32 AM				

RIGHT-OF-WAY CLOSURE CANVASS FORM

All owners and holders of option on property abutting the proposed closure must sign the list below and express their opinion about this closure. A map showing the location and addresses of these properties must accompany this application.

		House	to Home Renovation a	nd Construction.	LLC
Planning	Name of Applicant	20,		,	
KNOXVILLE I KNOX COUNTY	Date Filed: Octobe		e Paid:	File Number:	2-A-22-SC
	Map Number:10	9 Zoning Di	strict: 🕅 City 🗌	County Sector :	
	Jurisdiction: 🛛	City	Council District		
INFORMATION:		and a second			
Name of Right-of-Way	Boggs Ave				
Type of Right-of-Way:	Street Alle	/			
Location of Right-of-W	•				
BETWEEN (City Block of	or Lot where appropriat		chley St and 2302 San	of sharing a state of the state of the state of the	-
AND (City Block or Lot			225 Atchley St and 22		St
Right-of-Way is: In	Use Yes X No	Improved	l (example: paved)	res XNo	
Reason for Closure: The ro	ad was never impro	ved or complet	ed by the city. Upon in	quiries to the Kno	oxville
			were informed there ar		
the road. (ance the 2 adjacent lot		ggs Ave a
	buildable city l	ot which would	further add to the City	y tax base.	
TO BE CLOSED:					
From: (Street, Alley, Oth			To: (Street, Alley, Oth		
From: (Street, Alley, Oth Atchley Stree			To: (Street, Alley, Oth Sam Houstor		
Atchley Stree	t	APPLICATION	Sam Houston	n Street	
Atchley Stree	t CE RELATING TO THIS		Sam Houston	n Street	
Atchley Stree	t E RELATING TO THIS 54 Carrie Reagan Lu	n Knoxville TN	Sam Houston	5. housetohon	
Atchley Stree	t CE RELATING TO THIS	n Knoxville TN	Sam Houstor	n Street	neknox@gmail.cor • Email
Atchley Stree ALL CORRESPONDENC Beverly Linkous. 1 Name: (Print) Ar	t E RELATING TO THIS 54 Carrie Reagan Lu ddress • City	n Knoxville TN	Sam Houston	5. housetohon	
Atchley Stree ALL CORRESPONDENC Beverly Linkous. 1 Name: (Print) Ad AUTHORIZATION OF A	t E RELATING TO THIS 54 Carrie Reagan Lu ddress • City APPLICATION:	n Knoxville TN / • Sta	Sam Houston	5. housetohon Phone	
Atchley Stree ALL CORRESPONDENC Beverly Linkous. 1 Name: (Print) Ar AUTHORIZATION OF A I hereby certify that I a	t E RELATING TO THIS 54 Carrie Reagan Lu ddress • City APPLICATION: am the authorized ap	n Knoxville TN / • Sta plicant, or repr	Sam Houston	5. housetohon Phone	• Email
Atchley Stree ALL CORRESPONDENC Beverly Linkous. 1 Name: (Print) Ar AUTHORIZATION OF A	t E RELATING TO THIS 54 Carrie Reagan Li ddress • City APPLICATION: am the authorized ap ers of option on same	n Knoxville TN / • Sta plicant, or repr	Sam Houston	5. housetohon Phone	• Email
Atchley Stree ALL CORRESPONDENC Beverly Linkous. 1 Name: (Print) Ar AUTHORIZATION OF A	t E RELATING TO THIS 54 Carrie Reagan Li ddress • City APPLICATION: am the authorized ap ers of option on same	n Knoxville TN / • Sta plicant, or repr	Sam Houston	5. housetohon Phone	• Email
Atchley Stree ALL CORRESPONDENC Beverly Linkous. 1 Name: (Print) An AUTHORIZATION OF A I hereby certify that I a in this request or hold	t E RELATING TO THIS 54 Carrie Reagan Li ddress • City APPLICATION: am the authorized ap ers of option on same	n Knoxville TN / • Sta plicant, or repr signature:	Sam Houston	 Street bousetohom Phone and ALL property 	• Email

	ion on property abutting the proposed closure must s closure. A map showing the location and addresses of		
ADDRESS	SIGNATUR	Agree	Disagree
2302 Sam Houston St	Clark	Х	
2222 San Houston 3	A. My Gatchas Joh	X	
2303 Atchley St.	Dorcos Haus	X	
(*************************************			



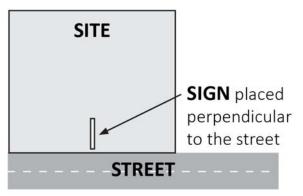
Numbers 1-3 correspond to Signature on pg 2 of application



Sign Posting & Removal Requirement

Revised April 2021

The Administrative Rules and Procedures of the Knoxville-Knox County Planning Commission require a sign to be posted on the property for each application subject to consideration by the Planning Commission, including the following applications: rezoning, plan amendment, concept plan, use on review/special use, planned development, right-of-way closure, and name change.



The required public notice sign(s) will be provided by Planning to the applicant when an application is submitted. If an application is submitted electronically, Planning staff will post the required sign. If a replacement sign(s) is needed, the applicant is responsible for picking up the new sign(s) from Planning and will be charged \$10 for each replacement.

LOCATION AND VISIBILITY

The sign must be posted on the nearest adjacent/frontage street and in a location clearly visible to vehicles traveling in either direction. If the property has more than one street frontage, the sign should be placed along the street that carries more traffic. Planning staff may recommend a preferred location for the sign to be posted at the time of application.

TIMING

The sign(s) must be posted **not less than 12 days prior to the scheduled Planning Commission public hearing** and must remain in place until the day after the meeting. In the case of a postponement, the sign can either remain in place or be removed and reposted not less than 12 days prior to the next Planning Commission meeting. The applicant is responsible for removing the sign after the application has been acted upon by the Planning Commission.

The individual below is responsible for posting and removing the sign(s) provided consistent with the above guidelines and between the dates of:

11/25/2022	and	12/9/2022
(applicant or staff to post sign)		(applicant to remove sign)
Applicant Name: <u>Beverly Linkous</u>		
Date: 10/21/22		X Sign posted by Staff
File Number: 12-A-22-SC	· · · · · · · · · · · · · · · · · · ·	Sign posted by Applicant