

CITY OF KNOXVILLE CLOSURE OF PUBLIC RIGHT-OF-WAY

► FILE #: 1-B-22-SC AGENDA ITEM #: 6

AGENDA DATE: 1/13/2022

► APPLICANT: CITY OF KNOXVILLE

TAX ID NUMBER: 95 N/A View map on KGIS

JURISDICTION: Commission District 6

SECTOR PLAN: Central City

GROWTH POLICY PLAN: N/A (Within City limits)

ZONING: N/A

WATERSHED: First Creek

► RIGHT-OF-WAY TO BE

CLOSED:

E. Jackson Ave.

► LOCATION: Between Patton Street and Florida Street

IS STREET:

(1) IN USE?: Yes(2) IMPROVED (paved)?: No

► APPLICANT'S REASON

FOR CLOSURE:

Redevelopment of property to support the planned multi-use stadium

project

DEPARTMENT-UTILITY

REPORTS:

No utilities submitted comments for this closure.

STAFF RECOMMENDATION:

- ► Approve closure of a sliver of the southern side of the E. Jackson Avenue right-of-way between Patton Street and Florida Street, since it is needed for the multi-use stadium/mixed use planned development, subject to 2 conditions.
 - 1. Project must obtain plan development approval, City Council and County Commission funding approval, and sufficient design must be completed to meet transportation needs subject to City Engineering approval before the closure can become effective. If the project does not meet the requirements, the closure shall become null and void and of no effect.
 - 2. The City will reserve easements for all existing drainage facilities and utilities located in or within five (5) feet of the property described herein. No easements are reserved if there are no current facilities within the closure area. If any existing facilities or utilities are found not feasible to the site development or use, they may be removed and relocated, subject to City Engineering and/or other applicable easement holder review and approval.

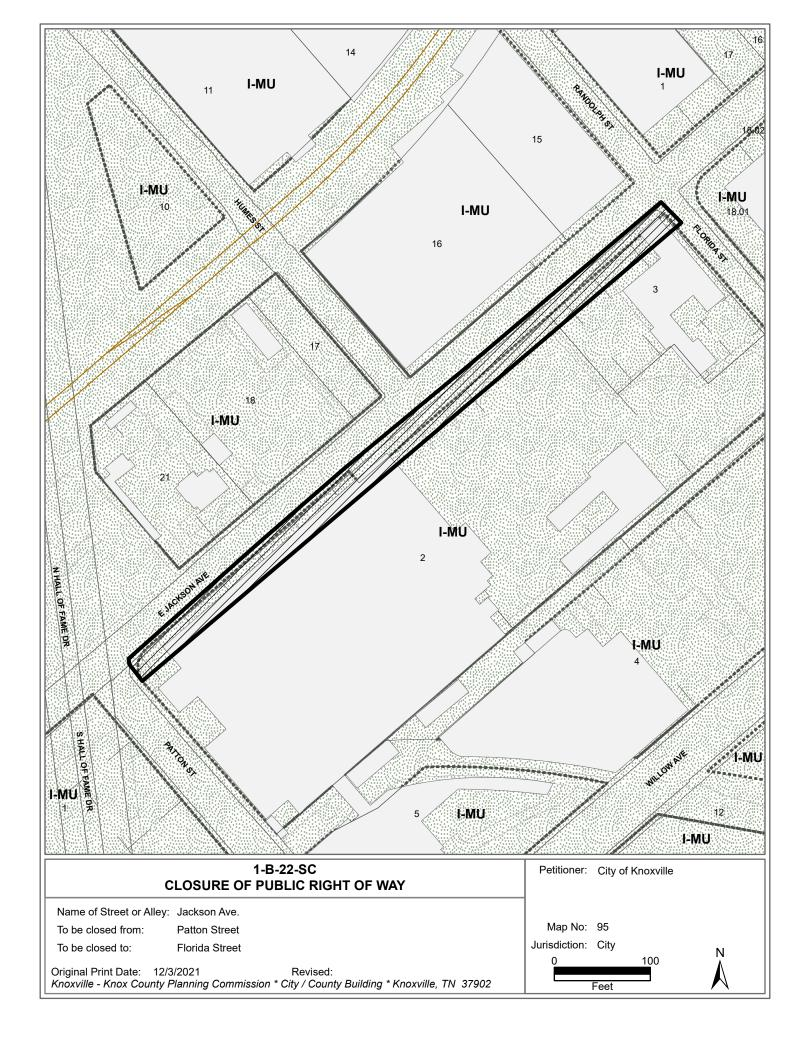
COMMENTS:

- 1. This request is to close a sliver of the southern side of the E. Jackson Avenue right-of-way between Patton Street and Florida Street.
- 2. The buildings abutting the right-of-way to be closed have been demolished to make way for the stadium project.
- 3. No address changes would be necessitated with this closure.

- 4. Staff has received no objections from the general public.
- 5. Other than comments received from City Engineering (approval conditions 1 and 2), no departments and organizations had any comments.

If approved, this item will be forwarded to Knoxville City Council for action on 2/8/2022 and 2/22/2022. If denied, Knoxville-Knox County Planning Commission's action is final, unless the action to deny is appealed to Knoxville City Council. The date of the appeal hearing will depend on when the appeal application is filed. Appellants have 15 days to appeal a Planning Commission decision in the City.

AGENDA ITEM #: 6 FILE #: 1-B-22-SC 12/30/2021 03:31 PM MICHELLE PORTIER PAGE #: 6-2





Memo

DECEMBER 7, 2021

Knoxville Utilities Board
Steve Borden, Regional Director, TN Dept. of Transportation
Harold Cannon, Director, Department of Engineering
Steve King, Department of Engineering
Sonny Partin, Fire Marshall
Shannon Sims, AT&T
Ben Davidson, Department of Engineering
Charlotte Goforth, Department of Engineering

From: Michelle Portier, Senior Planner, Knoxville-Knox County Planning

RE: REQUEST CLOSURE OF A SLIVER OF THE SOUTHERN SIDE OF THE E. JACKSON AVE. RIGHT-OF-WAY BETWEEN PATTON ST. AND FLORIDA ST. (1-B-22-SC)

Please give us the following information in writing regarding this proposed closure, adding any conditions you wish considered with this request:

- 1 Is there any present or anticipated future need for this street/alley which in your opinion would warrant retaining it for public use?
- **2** What present use does it serve?
- **3** What future use is anticipated?
- 4 If closed (vacated), would easements meet your needs?
- **5** If easement will meet needs, please state easements required.
- **6** If your department opposes vacating the ROW, please indicate the rationale.

This request will be considered by the Knoxville-Knox County Planning Commission on January 13, 2022. A map showing the street or alley in question is attached for your information.

PLEASE NOTE: Failure to reply to our office by Monday, December 20, 2021 will be considered as no objection by your agency.

C: Amy Brooks, Executive Director, Knoxville-Knox County Planning Attachment: Application

CITY OF KNOXVILLE



Engineering
Benjamin D. Davidson, PLS
Technical Services Administrator

December 20, 2021

Knoxville-Knox Planning City-County Building, Suite 403 Knoxville, Tennessee 37902

SUBJECT: Proposed Closure of a southern portion of E Jackson Ave to support City project for multi-use stadium; MPC File # 1-B-22-SC; Near City Blocks 07208, 07282 and 07255

The City Engineering Department has no comments to close the above-described right-of-way area subject to the following conditions:

- 1. Project must obtain plan development approval, City/Council and County Commission funding approval and sufficient design being completed to meet transportation needs, subject to Engineering approval, before the closure can become effective. If the project does not meet the requirements the closure shall become null and void and of no effect.
- 2. City will reserve easements for all drainage facilities and utilities, **if there are any current facilities**, located in or within five (5) feet of the property described herein. No easements are reserved if there are no current facilities within the closure area. If any existing facilities or utilities are found not feasible to the site development or use, they may be removed and relocated, subject to City Engineering and/or other applicable easement holder review and approval.
- 3. Applicant must provide metes and bounds and/or map exhibit to sufficiently describe and locate the closure area. The description must be performed and certified by a TN licensed land surveyor before City Council approval.



Dori Caron dori.caron@knoxplanning.org

January 2022 right-of-way closures 1-A-22-SC, 1-B-22-SC, 1-C-22-SC AND 1-D-22-SC

Sonny Partin <spartin@knoxvilletn.gov> To: Dori Caron <dori.caron@knoxplanning.org> Thu, Dec 16, 2021 at 8:07 AM

Good morning Dori,

All four closures approved by us.

Asst. Chief Sonny Partin, C.F.P.S. Fire Marshal City of Knoxville Fire Dept. City County Bldg. 400 Main St. Suite 466 Knoxville Tn. 37902

[Quoted text hidden]

<ROW Package_1-A-22-SC.pdf>

<ROW Package 1-B-22-SC.pdf>

<ROW Package_1-C-22-SC.pdf>

<ROW Package_1-D-22-SC.pdf>

Addressing Department Review and Comments

Planning
KNOXVILLE I KNOX COUNTY

400 Main Street Suite 403 Knoxville, TN 37902 P: 865.215.2507

F: 865.215.2237

File #: 1-B-22-SC **Tax Parcel ID:** 095

Subdivision:

Owner:

Applicant: Ben Davidson **Company:** City of Knoxville

Email: bdavidson@knoxvilletn.gov

Date Submitted: 11/30/21

Review Type: Closure

Unit or Phase:

Phone:

Office: 865.215.4615

Cell: Fax:

All subdivision and street names must conform to the Knoxville/Knox County Street Uniform Naming and

Addressing Ordinance, Subdivision Regulations and the Administrative Rules of the Planning Commission.

Visit our website: http://www.knoxplanning.org/addressing for a list of existing and available street names.

Proposed or Existing Subdivision or Street Names	Results of Review, Corrections, and Comments (date subdivision or street name reserved)	Approved, Pending, Denied, Revise, Note	
E Jackson Avenue (portion of the south side)	No address changes are anticipated if this closure is approved.	Note	

Comments may be modified based on new information from updated plans, field reviews or other agencies.

Andrea Kupfer (865.215.3797)	Review date:	Donna Hill (865.215.3872)	Review date:
andrea.kupfer@knoxplanning.org	12/6/2021	donna.hill@knoxplanning.org	Dec 29, 2021



RIGHT-OF-WAY CLOSURE

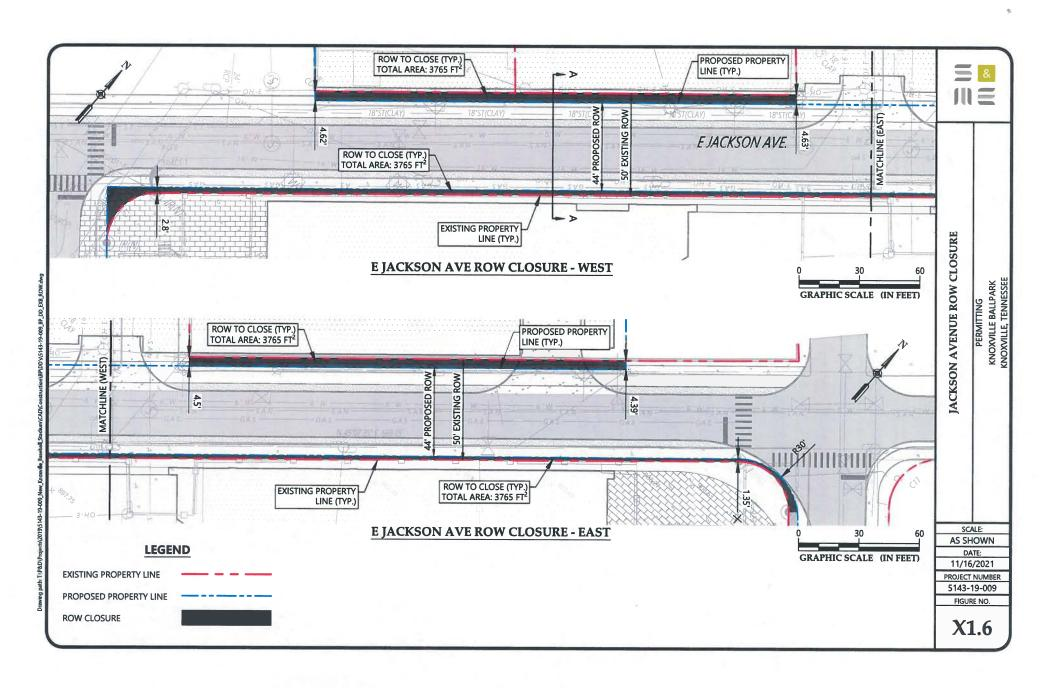
Lanning				
KNOXVILLE KNOX COUNTY	Date Filed: 11/30/2021	Fee Paid: N/A File Number: 1-B-22-SC		
	Map Number: 095 Zoning	g District: I-MU ☑ City ☐ County Sector : central		
	Jurisdiction: ☑ City 6	Council District		
INFORMATION:				
Name of Right-of-Way	E Jackson Ave (a portion o	of the south side)		
Type of Right-of-Way:				
Location of Right-of-W				
	or Lot where appropriate) 07282	Patton St.		
AND (City Block or Loty	where appropriate) 97208 and 07	7255 Florida St.		
		oved (example: paved) ☑Yes ☐No		
		port the planned multiuse stadium project.		
TO BE CLOSED:				
From: (Street, Alley, Other southern portion of E.J.	er) ackson Ave from Patton St	To: (Street, Alley, Other) Florida St (see attached map exhibit)		
The southern point of the radius of the northwest		The southern point of the radius of the northeast		
property line of parcel 095HB002		property line of parcel 095HB003		
ALL CORRESPONDENCE	DELATING TO THE ADDITIONAL	ON CHOILE DE CENT TO		
ALL CORRESPONDENCE	RELATING TO THIS APPLICATION	DIV SHOOFD RE SENT TO:		
Ben Davidson City C	oung Bldg., Room 473, Knox	ville, TN 37902, 215-4615, bdavidson@knoxvilletn.gov		
Name: (Print) Ad	dress • City •	State • Zip • Phone • Email		
AUTHORIZATION OF A	PPLICATION:			
I hereby certify that I are in this request or holder		epresenting the applicant and ALL property owners involved		
in this request of florac		Benjamin D. Davidson		
	Signature:			
Benjamin Davidson City Coung Bldg., Room 473, Knoxville, TN 37902, 215-4615, bdavidson@knoxvilletn.gov				
Name: (Print) Add	dress • City • S	State • Zip • Phone • Email		
APPLICATION ACCEPTE	D BY: Michelle Portier			

Michele Portis

RIGHT-OF-WAY CLOSURE CANVASS FORM

All owners and holders of option on property abutting the proposed closure must sign the list below and express their opinion about this closure. A map showing the location and addresses of these properties must accompany this application.

ADDRESS	SIGNATURE	Agree	Disagree
400 E Jackson Ave (095HB002)	Dough Ellentha	X	
0 E Jackson Ave (095HB003)	Danle Etable	X	
651 Winona Ave (005HB004)	1/2		
601 E Jackson (095AM016)	MUTH	X	
			. 7
			-

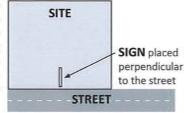




Sign Posting & Removal Requirement

Revised April 2021

The Administrative Rules and Procedures of the Knoxville-Knox County Planning Commission require a sign to be posted on the property for each application subject to consideration by the Planning Commission, including the following applications: rezoning, plan amendment, concept plan, use on review/special use, planned development, right-ofway closure, and name change.



The required public notice sign(s) will be provided by Planning to the applicant when an application is submitted. If an application is submitted electronically, Planning staff will post the required sign. If a replacement sign(s) is needed, the applicant is responsible for picking up the new sign(s) from Planning and will be charged \$10 for each replacement.

LOCATION AND VISIBILITY

The sign must be posted on the nearest adjacent/frontage street and in a location clearly visible to vehicles traveling in either direction. If the property has more than one street frontage, the sign should be placed along the street that carries more traffic. Planning staff may recommend a preferred location for the sign to be posted at the time of application.

TIMING

The sign(s) must be posted not less than 12 days prior to the scheduled Planning Commission public hearing and must remain in place until the day after the meeting. In the case of a postponement, the sign can either remain in place or be removed and reposted not less than 12 days prior to the next Planning Commission meeting. The applicant is responsible for removing the sign after the application has been acted upon by the Planning Commission.

The individual below is responsible for posting and removing the sign(s) provided consistent with the above guidelines and between the dates of:

Dec 29, 2021 and	Jan 14,0021
(applicant or staff to post sign)	(applicant to remove sign) / OWNER
Applicant Name: City of Knowble Date: 11-30-2021	Doug Kirchhofel
File Number: 1-B-22-SC	Sign posted by Applicant

Knoxville-Knox County Planning | KnoxvPlanning.org 400 Main Street, Suite 403 | Knoxville, TN 37902 | 865.215.2500